

Brussels, 9 February 2024 (OR. en)

6250/24

LIMITE

PECHE 55 **CODEC 320**

Interinstitutional File: 2023/0206(COD)

'I' ITEM NOTE

From:	General Secretariat of the Council
To:	Permanent Representatives Committee (Part 1)
No. Cion doc.:	COM (2023) 362 final
Subject:	Proposal for a REGULATION OF THE EUROPEAN PARLIAMENT AND OF THE COUNCIL laying down conservation, management and control measures applicable in the area covered by the Convention on future multilateral cooperation in the North-East Atlantic fisheries, amending Regulation (EU) 2019/1241 of the European Parliament and of the Council and Council Regulation (EC) No 1224/2009, and repealing Council Regulation (EEC) No 1899/85 and Regulation (EU) No 1236/2010 - Confirmation of the final compromise text with a view to agreement at first reading

I. **BACKGROUND/INTRODUCTION**

- 1. On 30 June 2023, the Commission submitted to the Council and the European Parliament a proposal for a Regulation of the European Parliament and of the Council laying down conservation, management and control measures applicable in the area covered by the Convention on future multilateral cooperation in the North-East Atlantic fisheries¹, which aims, amongst others, to implement into Union law measures adopted by the North-East Atlantic Fisheries Commission (NEAFC) and agreements reached in coastal states consultations on certain pelagic fisheries.
- 2. The draft Regulation is based on Article 43(2) of the Treaty on the Functioning of the European Union (TFEU) (ordinary legislative procedure).

LO/lf 6250/24 LIFE.2 LIMITE EN

ST 11316/23 + ADD 1

- 3. The European Economic and Social Committee delivered its opinion on 20 September 2023.²
- 4. At its meeting on 24 January 2024, the <u>Permanent Representatives Committee</u> granted the Presidency a mandate to enter into negotiations with the European Parliament.³
- 5. On 25 and 31 January, the <u>Working Party on Fisheries Policy</u> examined the European Parliament's amendments, which had been decided on 23 January, and agreed to grant the Presidency certain flexibilities in order to allow for an agreement.⁴
- 6. Inter-institutional negotiations at technical level were held on 26 January and 2 February and a provisional agreement was reached between the co-legislators, resulting in the final compromise text as set out in the annex to this note. The Presidency debriefed the Working Party on the negotiations on 9 February and received full support for the final compromise text.⁵

II. CONCLUSION

- 7. The Permanent Representatives Committee is therefore invited to:
 - (a) confirm agreement on the final compromise text as set out in the annex to this note with a view to reaching an agreement at first reading with the European Parliament;
 - (b) authorise the Chair of the Permanent Representatives Committee to send a letter to inform the Chair of the European Parliament's Committee on Fisheries that, should the European Parliament adopt its position at first reading on the text of the proposal in the exact form as set out in the annex to this note, and subject to revision of that text by the lawyer-linguists of both institutions, the Council will approve the European Parliament's position and the act will be adopted in the wording which corresponds to the European Parliament's position.

-

² ST 13519/23

³ ST 5357/24, ST 13513/23 REV 3 and ST 13513/23 ADD 1 REV 1

⁴ ST 5589/24 + ADD 1 and WK 1241/2024

⁵ ST 6135/24

3

2023/0206 (COD)

Proposal for a

REGULATION OF THE EUROPEAN PARLIAMENT AND OF THE COUNCIL

laying down conservation, management and control measures applicable in the area covered by the Convention on future multilateral cooperation in the North-East Atlantic fisheries, amending Regulation (EU) 2019/1241 of the European Parliament and of the Council and Council Regulation (EC) No 1224/2009, and repealing Council Regulations (EEC) No 1899/85 and (EEC) No 1638/87 and Regulation (EU) No 1236/2010

THE EUROPEAN PARLIAMENT AND THE COUNCIL OF THE EUROPEAN UNION,

Having regard to the Treaty on the Functioning of the European Union, and in particular Article 43(2) thereof,

Having regard to the proposal from the European Commission,

After transmission of the draft legislative act to the national parliaments,

Having regard to the opinion of the European Economic and Social Committee¹

Acting in accordance with the ordinary legislative procedure,

Whereas:

(1) One of the objectives of the Common Fisheries Policy, as set out in Regulation (EU) No 1380/2013 of the European Parliament and of the Council², is to ensure exploitation of marine biological resources in a way that provides sustainable economic, environmental

6250/24 LO/lf
LIFE.2 LIMITE

^{1 [}Opinion reference]

Regulation (EU) No 1380/2013 of the European Parliament and of the Council of 11 December 2013 on the Common Fisheries Policy, amending Council Regulations (EC) No 1954/2003 and (EC) No 1224/2009 and repealing Council Regulations (EC) No 2371/2002 and (EC) No 639/2004 and Council Decision 2004/585/EC (OJ L 354, 28.12.2013, p. 22).

and social conditions. Furthermore, in accordance with Article 28 of that Regulation, the Union is to ensure that its fishing activities outside Union waters are based on the same principles and standards as those applicable under Union law in the area of the CFP, while promoting a level-playing field for Union operators vis-à-vis third-country operators.

- By Council Decision 98/392/EC³, the Union approved the United Nations Convention on the Law of the Sea. By Council Decision 98/414/EC⁴, the Union approved the Agreement for the Implementation of that Convention relating to the conservation and management of straddling fish stocks and highly migratory fish stocks, which contain principles and rules with regard to the conservation and management of the living resources of the sea. In the framework of its wider international obligations, the Union takes part in efforts made in the high seas to conserve fish stocks.
- (3) By Council Decision 81/608/EEC⁵, the European Economic Community approved the Convention on Future Multilateral Cooperation in the North-East Atlantic Fisheries ('NEAFC Convention'), which established the North-East Atlantic Fisheries Commission (NEAFC). The 2004 and 2006 amendments to the NEAFC Convention were approved by Council Decision 2009/550/EC⁶. The amendments formally entered into force on 29 October 2013, although, in accordance with the 2005 Declaration on the Interpretation and Implementation of the Convention on the Future Multilateral Cooperation in North-East Atlantic Fisheries (the London Declaration), it was agreed to implement the amendments on a provisional basis from their adoption, pending their entry into force.

6250/24 LO/lf 4
LIFE.2 **LIMITE EN**

Council Decision of 23 March 1998 concerning the conclusion by the European Community of the United Nations Convention of 10 December 1982 on the Law of the Sea and the Agreement of 28 July 1994 relating to the implementation of Part XI thereof (OJ L 179, 23.6.1998, p. 1).

Council Decision 98/414/EC of 8 June 1998 on the ratification by the European Community of the Agreement for the implementing of the provisions of the United Nations Convention on the Law of the Sea of 10 December 1982 relating to the conservation and management of straddling stocks and highly migratory fish stocks (OJ L 189, 3.7.1998, p. 14).

Council Decision of 13 July 1981 concerning the conclusion of the Convention on Future Multilateral Cooperation in the North-East Atlantic Fisheries (OJ L 227, 12.8.1981, p. 21).

Council Decision of 5 March 2009 on the approval of amendments to the Convention on future multilateral cooperation in the North-East Atlantic Fisheries allowing for the establishment of dispute settlement procedures, the extension of the scope of the Convention and a review of the objectives of the Convention (OJ L 184, 16.7.2009, p. 12).

- (4) The NEAFC Convention aims to ensure the long-term conservation and optimum utilisation of the fishery resources in the Convention Area, providing sustainable economic, environmental and social benefits. To that end, ▶ NEAFC ▶ has the authority to adopt legally binding decisions ('recommendations') for the conservation, management and control of fishery resources under its purview. These recommendations are essentially addressed to the NEAFC Contracting Parties, but also contain obligations for operators (e.g. masters of fishing vessels). Such measures may become binding upon the Union and, in the case of the Union, are to be implemented into Union law to the extent to which they are not already covered by Union law.
- NEAFC Recommendation 19:2014⁷ establishes measures to protect vulnerable marine ecosystems by determining areas closed for bottom fishing, existing bottom fishing areas and the requirements for exploratory fishing. Certain parts of that Recommendation have been implemented into Union law by Regulation (EU) 2019/1241 of the European Parliament and of the Council⁸. It is therefore appropriate that this Regulation ensures full implementation into Union law of that Recommendation in its entirety, *noting that the Union has a possibility established in Recommendation 19:2014 to propose to NEAFC that certain areas, where ICES advises that in those areas significant adverse impacts on vulnerable marine ecosystems are not considered likely, be removed or amended.*
- (6) The NEAFC has also adopted recommendations 01:2023⁹ and 04:2023¹⁰ establishing closed areas for redfish in the Irminger Sea and for Rockall haddock. Those recommendations should be implemented in Union law.
- (7) For certain fisheries, NEAFC was not in a position to adopt relevant recommendations. Nevertheless, conservation measures should be adopted in line with the Union positions expressed in NEAFC to ensure conservation benefits for those stocks.

https://www.neafc.org/system/files/Recommendation-04_Rockall-Haddock.pdf

6250/24 LO/If 5 LIFE.2 **LIMITE EN**

https://www.neafc.org/system/files/Recommendation-19-2014-VME-protection-as-amended-by-Rec-09-2015-Rec-10-2018-Rec-10-2021-Rec-06-and-07-2023.pdf

Regulation (EU) 2019/1241 of the European Parliament and of the Council of 20 June 2019 on the conservation of fisheries resources and the protection of marine ecosystems through technical measures, amending Council Regulations (EC) No 1967/2006, (EC) No 1224/2009 and Regulations (EU) No 1380/2013, (EU) 2016/1139, (EU) 2018/973, (EU) 2019/472 and (EU) 2019/1022 of the European Parliament and of the Council and repealing Council Regulations (EC) No 894/97, (EC) No 850/98, (EC) No 2549/2000, (EC) No 254/2002, (EC) No 812/2004 and (EC) No 2187/2005 (OJ L 198, 25.7.2019, p. 105).

https://www.neafc.org/system/files/Recommendation-01 Redfish-Irminger-Sea.pdf

- (8) The last implementation into Union law of control measures adopted by NEAFC was enacted by Regulation (EU) No 1236/2010¹¹. Since then, NEAFC has amended some measures that are already in force and adopted new measures that are not yet implemented into Union law. This relates in particular to control measures under the NEAFC Scheme of control and enforcement (the Scheme).
- (9) The Scheme is a recommendation establishing control and enforcement measures applicable to vessels flying the flag of Contracting Parties and operating in the Regulatory Area, arrangements for inspection and surveillance procedures at sea in the NEAFC Regulatory Area, and procedures in case of infringement which must be implemented by the Contracting Parties. It includes certain control measures applicable to the Convention Area, covering waters under the jurisdiction of the NEAFC Contracting Parties, such as requirements on labelling for frozen fish. The Scheme also provides for a port state control system applicable to fishing vessels of NEAFC Contracting Parties carrying on board fishery resources from the Convention Area and intending to call ports of another Contracting Party. This system requires a prior notification from the operator, to be verified by the flag Contracting Party, before the port State grants the authorisation to land, tranship or make use of other port services.
- (10) NEAFC Recommendation 19:2019¹² introduced an electronic reporting system (ERS) for the communication of data between the NEAFC Contracting Parties and the NEAFC Secretariat based on the FLUX UN/CEFACT standard for sustainable fisheries management. The introduction of this standard is associated with the entry into force of a new NEAFC Scheme of control and enforcement. It is necessary to implement this recommendation into Union law.
- (11) In 2022, the Union, the Faroe Islands, Greenland, Iceland, Norway and the United Kingdom held consultations on control measures for certain pelagic fisheries in the North-East Atlantic. Those consultations were concluded in November 2022, on the basis of the Union position endorsed by the Council on 14 October 2022. The measures agreed in these

6250/24 LO/If 6 LIFE.2 **LIMITE EN**

Regulation (EU) No 1236/2010 of the European Parliament and of the Council of 15 December 2010 laying down a scheme of control and enforcement applicable in the area covered by the Convention on future multilateral cooperation in the North-East Atlantic fisheries and repealing Council Regulation (EC) No 2791/1999 (OJ L 348, 31.12.2010, p. 17)

https://www.neafc.org/system/files/Recommendation%2019_Introducing-ERS-based-on-FLUX-UN-CEFACT.pdf

consultations¹³ should be implemented into Union law. In accordance with the agreement of the Parties to these fisheries consultations, the application of certain measures should be deferred in order to provide for sufficient implementation time. *Those measures fully reach their objectives only if all parties to relevant fisheries consultations fully commit to the principles of sustainable management of fish stocks and mutual cooperation and refrain from adopting unilateral fisheries measures.*

- (11a) In landing and processing facilities where more than 3 000 tonnes of certain pelagic stocks are weighed per calendar year and where landings above 10 tonnes of those stocks occur, thus excluding small-scale coastal and artisanal fishing, only landings and weighing of landings above 10 tonnes should be monitored through camera and sensor technologies. All landings should be counted to determine the threshold of 3 000 tonnes. The Member States should make publicly available the list of ports that meet such conditions. The Commission should be empowered to adjust thresholds and methods for calculating them if adjustments and precisions are made to these aspects in future agreements reached between coastal States or within the framework of NEAFC.
- (11b) The implementation of the provisions established in Article 52 may benefit from support under the European Maritime Fisheries and Aquaculture Fund established by Regulation (EU) 2021/1139 of the European Parliament and of the Council.
- (12) Personal data processed in the framework of this Regulation should be treated in accordance with the applicable provisions of Regulations of the European Parliament and of the Council (EU) 2016/679¹⁴ and (EU) 2018/1725¹⁵. In order to ensure the fulfilment of obligations under this Regulation, the personal data should be stored for no longer than 5 years after receiving the relevant data. In the event that the personal data in question are

6250/24 LO/If 7 LIFE.2 **LIMITE EN**

Agreed Record signed by Heads of Delegation of respective Parties in November 2022 (https://oceans-and-fisheries.ec.europa.eu/system/files/2022-12/2022-coastal-states-fisheries-consultations-control-measures_en.pdf).

Regulation (EU) 2016/679 of the European Parliament and of the Council of 27 April 2016 on the protection of natural persons with regard to the processing of personal data and on the free movement of such data, and repealing Directive 95/46/EC (General Data Protection Regulation) (OJ L 119, 4.5.2016, p. 1).

Regulation (EU) 2018/1725 of the European Parliament and of the Council of 23 October 2018 on the protection of natural persons with regard to the processing of personal data by the Union institutions, bodies, offices and agencies and on the free movement of such data, and repealing Regulation (EC) No 45/2001 and Decision No 1247/2002/EC (OJ L 295, 21.11.2018, p. 39).

needed for the follow-up of complaints, infringements, judicial or administrative procedures, Member States and the Commission should be able to retain certain data until the end of the concerned administrative or judicial proceedings or the time needed for the application of sanctions. Moreover, safeguards in particular against misuse, including accidental or unlawful destruction or accidental loss, alteration, unauthorised disclosure or access should be laid down in accordance with the requirements set out in Regulations (EU) 2016/679 and 2018/1725 and in this Regulation.

- (13) The European Data Protection Supervisor was consulted in accordance with Article 42(1) of Regulation (EU) 2018/1725 of the European Parliament and of the Council and delivered an opinion on [date]¹⁶.
- (14)In order to swiftly implement into Union law future NEAFC Recommendations amending or supplementing the ones referred to in this Regulation, power to adopt acts in accordance with Article 290 of the Treaty on the Functioning of the European Union (TFEU) should be delegated to the Commission in respect of amending provisions concerning procedures for the notification of contact points, transmission of notifications and authorisations of fishing vessels, communications of transhipments, communications to the NEAFC Secretariat, global reporting of catch and fishing effort, notification of deployments of inspection vessels and aircrafts, notifications of infringements, surveillance, and the notification of infringements; requirements for stowage plans, list of regulated resources, vulnerable marine ecosystem (VME) indicator species, coordinates of the existing bottom fishing areas, technical measures applicable in the Regulatory Area; data elements of messages, production logbook, electronic fishing logbook and port of landing reports; data transmission formats, procedures for fisheries monitoring centers to manually validate messages; data elements for the notification of inspector and inspection platforms, surveillance activities and surveillance and sighting reports; inspection report templates, rules on the construction and use of boarding ladders, data elements of the notification of designation of ports and templates of the port state control forms. In order to swiftly implement into Union law future measures endorsed by the Union and other North East Atlantic coastal States in consultations relating to the control of certain pelagic fisheries, the power to adopt acts in accordance with Article 290 of the TFEU should also be delegated to the Commission in respect of amending provisions concerning restrictions for

6250/24 LO/If EN

^{16 [}Opinion reference].

- pelagic vessels on catch handling and discharge, derogations on the prohibition to use automatic grading equipment and move-on provisions.
- (15) It is of particular importance that the Commission carries out appropriate consultations during its preparatory work, including at expert level, and that those consultations be conducted in accordance with the principles laid down in the Interinstitutional Agreement on Better Law-Making of 13 April 2016¹⁷. In particular, to ensure equal participation in the preparation of delegated acts, the European Parliament and the Council receive all documents at the same time as Member States' experts and their experts systematically have access to meetings of Commission expert groups dealing with the preparation of delegated acts.
- were last implemented into Union law by Council Regulation (EEC) No 1899/85¹⁸ and (EEC) No1638/87¹⁹, as well as and Annex XII to Regulation (EU) 2019/1241 of the European Parliament and of the Council²⁰. In the interest of clarity, simplification and legal certainty, Article 5(h), Chapter VI and Annex XII to Regulation (EU) 2019/1241 are deleted and replaced by the provisions in this Regulation. Council Regulation (EEC) No 1899/85 and (EEC) No 1638/87 are repealed and replaced by the provisions in this Regulation.

Interinstitutional Agreement between the European Parliament, the Council of the European Union and the European Commission on Better Law-Making (OJ L 123, 12.5.2016, p. 1).

6250/24 LO/If 9 LIFE.2 **LIMITE EN**

Council Regulation (EEC) No 1899/85 of 8 July 1985 establishing a minimum mesh size for nets used when fishing for capelin in that part of the zone of the Convention on future multilateral cooperation in the north-east Atlantic fisheries which extends beyond the maritime waters falling within the fisheries jurisdiction of Contracting Parties to the Convention (OJ L 179, 11.7.1985, p. 2).

Council Regulation (EEC) No 1638/87 of 9 June 1987 fixing the minimum mesh size for pelagic trawls used in fishing for blue whiting in that part of the area covered by the Convention on Future Multilateral Cooperation in the North-East Atlantic Fisheries which extends beyond the maritime waters falling within the fisheries jurisdiction of Contracting Parties to the Convention (OJ L 153, 13.6.1987, p. 7).

Regulation (EU) 2019/1241 of the European Parliament and of the Council of 20 June 2019 on the conservation of fisheries resources and the protection of marine ecosystems through technical measures, amending Council Regulations (EC) No 1967/2006, (EC) No 1224/2009 and Regulations (EU) No 1380/2013, (EU) 2016/1139, (EU) 2018/973, (EU) 2019/472 and (EU) 2019/1022 of the European Parliament and of the Council, and repealing Council Regulations (EC) No 894/97, (EC) No 850/98, (EC) No 2549/2000, (EC) No 254/2002, (EC) No 812/2004 and (EC) No 2187/2005 (OJ L 198, 25.7.2019, p. 1050).

- (17) For the same reasons, Articles 54b and 54c of Council Regulation (EC) No 1224/2009²¹ containing certain control measures for pelagic fisheries are deleted and replaced by the provisions in this Regulation.
- (18) The NEAFC control measures were last implemented into Union law by Regulation (EU) No 1236/2010 of the European Parliament and of the Council²². Therefore, Regulation (EU) No 1236/2010 is repealed and replaced by this Regulation;

HAVE ADOPTED THIS REGULATION:

TITLE I GENERAL PROVISIONS

Article 1

Subject matter

- 1. This Regulation:
 - (a) lays down conservation and management measures and implements the amendments to the Scheme of control and enforcement adopted by the North-East Atlantic Fisheries Commission (the NEAFC Scheme);
 - (b) establishes measures for certain pelagic fisheries in the Convention Area and Union waters of the Committee for Eastern Central Atlantic Fisheries (CECAF) area, as

6250/24 LO/If 10 LIFE.2 **LIMITE EN**

Council Regulation (EC) No 1224/2009 of 20 November 2009 establishing a Community control system for ensuring compliance with the rules of the Common Fisheries Policy, amending Regulations (EC) No 847/96, (EC) No 2371/2002, (EC) No 811/2004, (EC) No 768/2005, (EC) No 2115/2005, (EC) No 2166/2005, (EC) No 388/2006, (EC) No 509/2007, (EC) No 676/2007, (EC) No 1098/2007, (EC) No 1300/2008, (EC) No 1342/2008 and repealing Regulations (EEC) No 2847/93, (EC) No 1627/94 and (EC) No 1966/2006 (OJ L 343, 22.12.2009, p. 1).

Regulation (EU) No 1236/2010 of the European Parliament and of the Council of 15 December 2010 laying down a scheme of control and enforcement applicable in the area covered by the Convention on future multilateral cooperation in the North-East Atlantic fisheries and repealing Council Regulation (EC) No 2791/1999 (OJ L 348, 31.12.2010, p. 17).

- specified in Annex II to Regulation (EC) No 216/2009 of the European Parliament and the Council²³; and
- (c) amends certain provisions of Regulation (EU) 2019/1241 of the European Parliament and of the Council and of Council Regulation (EC) No 1224/2009.
- 2. This Regulation applies *notwithstanding* the obligations set out in existing regulations in the fisheries sector, in particular Regulation of the European Parliament and of the Council (EU) 2017/2403²⁴, and Council Regulations (EC) No 1005/2008²⁵ and (EC) No 1224/2009.

TITLE II NEAFC MEASURES

Chapter I SCOPE AND DEFINITIONS

Article 2

Scope

Title II of this Regulation applies to:

- (a) Union fishing vessels operating in the Regulatory Area under the auspices of NEAFC;
- (b) Union vessels with catches on board from the Convention Area, where specifically referred to; and

6250/24 LO/lf 11 LIFE.2 **LIMITE EN**

Regulation (EC) No 216/2009 of the European Parliament and of the Council of 11 March 2009 on the submission of nominal catch statistics by Member States fishing in certain areas other than those of the North Atlantic (OJ L 87, 31.3.2009, p. 1).

Regulation (EU) 2017/2403 of the European Parliament and of the Council of 12 December 2017 on the sustainable management of external fishing fleets, and repealing Council Regulation (EC) No 1006/2008 (OJ L 347, 28.12.2017, p. 81).

Council Regulation (EC) No 1005/2008 of 29 September 2008 establishing a Community system to prevent, deter and eliminate illegal, unreported and unregulated fishing, amending Regulations (EEC) No 2847/93, (EC) No 1936/2001 and (EC) No 601/2004 and repealing Regulations (EC) No 1093/94 and (EC) No 1447/1999 (OJ L 286, 29.10.2008, p. 1).

(c) third country vessels with catches on board from the Convention Area in Union waters or ports, where specifically referred to.

Article 3

Definitions

For the purposes of this Regulation, the definitions set out in Article 4 of Regulation (EU) No 1380/2013 of the European Parliament and of the Council and Article 4 of Regulation (EC) No 1224/2009 of the Council shall apply, unless otherwise provided for in this Regulation. The following definitions shall also apply:

- 1. 'NEAFC' means the North-East Atlantic Fisheries Commission;
- 2. 'Convention Area' means the areas
 - (a) within those parts of the Atlantic and Arctic Oceans and their dependent seas which lie north of 36° north latitude and between 42° west longitude and 51° east longitude, but excluding:
 - the Baltic Sea and the Belts lying to the south and east of lines drawn from Hasenore Head to Gniben Point, from Korshage to Spodsbierg and from Gilbierg Head to the Kullen, and
 - ii. the Mediterranean Sea and its dependent seas as far as the point of intersection of the parallel of 36° latitude and the meridian of 5°36' west longitude
 - (b) within that part of the Atlantic Ocean north of 59° north latitude and between 44° west longitude and 42° west longitude.
- 3. 'Regulatory Area' means the waters of the Convention Area, which lie beyond the waters under the fisheries jurisdiction of Contracting Parties;
- 4. 'vulnerable marine ecosystems' or 'VMEs' means marine ecosystems identified using the criteria in paragraphs 42 and 43 of the Food and Agricultural Organisation (FAO) International Guidelines for the Management of Deep-Sea Fisheries in the High Seas;

- 5. 'regulated resources' means the fishery resources which are subject to recommendations under the Convention and are listed in Annex I;
- 6. 'VME indicator species' means the species that signals the occurrence of VMEs, as specified in Annex II;
- 7. 'bottom fishing' means the use of fishing gear that is likely to contact the seafloor during the normal course of fishing operations;
- 8. 'existing bottom fishing areas' means the portion of the Regulatory Area where bottom fishing occurred in the period between 1987 to 2007, as defined by the coordinates set out in Annex III;
- 9. 'exploratory bottom fishing' means all commercial bottom fishing within restricted bottom fishing areas or, if there are significant changes to the conduct and technology of bottom fishing, within existing bottom fishing areas;
- 10. 'fishing activities' means fishing, including joint fishing operations, fish processing operations, the transhipment or landing of fishery resources or products thereof and any other commercial activity in preparation for, or related to fishing, including packaging, transporting, refuelling or resupplying;
- 11. 'fishing vessel' means any vessel used or intended for use for the purpose of commercial exploitation of fishery resources, including fish processing vessels and vessels engaged in transhipment;
- 12. 'encounter' means the catch of VME indicator species above the following threshold levels:
 - (a) for a trawl tow and fishing gear other than longlines: the presence of more than 30 kg of live coral and/or 400 kg of live sponge; and
 - (b) for a longline set: the presence of VME indicators on 10 hooks per 1000 hook segment or per 1200 m section of long line, whichever is shorter;
- 13. 'VMS' means a fishing vessel monitoring system providing the competent authorities with data at regular intervals on the position, course and speed of the fishing vessel;

6250/24 LO/If 13 LIFE.2 **LIMITE EN**

- 14. 'report' means the standardised information related to fishing activities recorded by electronic means;
- 15. 'NEAFC Secretariat' means the NEAFC Secretary and other staff appointed by NEAFC in accordance with Article 3(7) of the Convention;
- 16. 'significant adverse impacts' means impacts referred to in paragraphs 17 to 20 of the FAO International Guidelines for the Management of Deep-Sea Fisheries in the High Seas;
- 17. 'fishery resources' means the resources of fish, molluscs, crustaceans and including sedentary species, excluding, in so far as they are dealt with by other international agreements, highly migratory species listed in Annex I of the United Nations Convention on the Law of the Sea of 10 December 1982, and anadromous stocks;
- 18. 'message' means the standardised form in which reports are exchanged between Contracting Parties and the NEAFC Secretariat or between Member States and the Commission;
- 19. 'Convention' means the Convention on future multilateral cooperation in North-East Atlantic fisheries²⁶;
- 20. 'IMO number' means a 7-digit number allocated by the International Maritime Organisation (IMO) or any other agency which has been given that authority at the time of construction or when a ship is first included in the IMO registry of ships;
- 21. 'electronic fishing logbook' means the record by *electronic* means of fishing activity details recorded by the master of a fishing vessel and transmitted to the flag State from the prior notification of entry into the Regulatory Area until the exit from the Regulatory Area.
- 22. 'FMC' means a land-based fisheries monitoring centre of the flag State;
- 23. 'prior notification' means a report on the intention to perform an activity in the future;

6250/24 LO/lf 14 LIFE.2 **LIMITE EN**

Convention on future multilateral cooperation in North-East Atlantic fisheries (OJ L 227 12.8.1981, p. 22).

- 24. 'fishing trip' means with regard to fishing activities in the Regulatory Area, any voyage of a fishing vessel during which fishing activities are conducted from the time of entry into until its exit from the Regulatory Area;
- 25. 'declaration' means a report of a fishing activity that is taking or has taken place at the time of its recording and transmission;
- 26. 'transhipment operation' means the direct transfer of any quantity of fishery resources *or products thereof* retained on board from one fishing vessel to another;
- 27. 'Contracting Parties' means the Contracting Parties to the Convention;
- 28. 'EFCA' means the European Fisheries Control Agency as established by Regulation (EU) 2019/473 of the European Parliament and of the Council²⁷;
- 29. 'port' means any place on shore used for landing or for the provision of services in relation to, or in support of, fishing activities, or a place on or close to the shore designated by a Contracting Party for transhipping of fishery resources;
- 30. 'joint fishing operation' means any operation between two or more fishing vessels where catch is taken from the fishing gear of one fishing vessel to another;
- 31. 'electronic data' means all documents, reports, messages and forms electronically transmitted and received pursuant to the provisions of the NEAFC Scheme;
- 32. 'closed bottom fishing areas' means areas closed to bottom fishing for the protection of VMEs in the Regulatory Area, as specified in point 8 of Annex IV;
- 33. 'non-Contracting Party vessel' means any vessel engaged in fishing activities that is neither flagged in a Contracting Party nor in an active cooperating non-Contracting Party to NEAFC, or fishing vessels for which there are reasonable grounds for suspecting them to be without nationality;
- 34. 'IUU fishing' means any illegal, unreported and unregulated fishing activities as defined in Article 2(1) to (4) of Regulation (EC) No 1005/2008; and

6250/24 LO/If 15 LIFE.2 **LIMITE EN**

Regulation (EU) 2019/473 of the European Parliament and of the Council of 19 March 2019 on the European Fisheries Control Agency (OJ L 83, 25.3.2019, p. 18).

35. 'CFR number' means the unique identification number of the vessel in the Union fishing fleet, irrespective of any national fishing fleet numbers and as referred to in Article 8 of the Commission Implementing Regulation (EU) 2017/218²⁸.

Chapter II CONSERVATION MEASURES

Article 4

Measures to protect VMEs

- 1. It shall be prohibited to conduct bottom trawling and fishing with static gear, including bottom set gillnets and bottom set longlines, outside the existing bottom fishing areas listed in Annex III sequentially joining with rhumb lines the indicated coordinates, which shall be measured according to the WGS84 system. This paragraph shall not apply to exploratory bottom fishing activities as set out in Article 5.
- 2. It shall be prohibited to conduct bottom trawling and fishing with static gear, including bottom set gillnets and bottom set longlines, within the areas listed in point 8 of Annex IV sequentially joining with rhumb lines the indicated coordinates, which shall be measured according to the WGS84 system.
- 3. The master of a Union fishing vessel carrying out bottom fishing shall quantify the catches of VME indicator species. Where the quantity of VME indicator species *amounts to* an encounter in a fishing operation, the master shall:
 - (a) if the encounter is discovered in connection with the hauling of a trawl gear, cease fishing and move out of an area defined as a 2 nautical mile wide band (polygon) on both sides of the track of the trawl haul during which an encounter occurred. The track is defined as the line joining consecutive VMS positions, supplemented by the most precise available positioning information, between the start and the end of the tow, extended by 2 nautical miles at both ends;

6250/24 LO/lf 16 LIFE.2 **LIMITE EN**

Commission Implementing Regulation (EU) 2017/218 of 6 February 2017 on the Union fishing fleet register (OJ L 34, 9.2.2017, p. 9).

- (b) if the encounter is discovered in connection with other bottom fishing gears, cease fishing and move away at least 2 nautical miles from the position that the evidence suggests is closest to the exact encounter location.
- 4. The master shall use all available sources of information and report without delay to the flag Member State the details of the incident, including the track or position determined pursuant to points (a) and (b) of paragraph 3.
- 4a. The accuracy of the information reported to the flag Member States shall be the responsibility of the master.
- 5. The flag Member State shall send without delay the details of the incident to the Commission, which shall forward this information to the NEAFC Secretariat.
- 6. Masters of Union fishing vessels shall *comply with* temporary closures in the areas identified *and communicated* by NEAFC following information on encounters with possible VMEs until the NEAFC Secretariat notifies the re-opening of those areas.

Article 5

Exploratory bottom fishing activities

- 1. Exploratory bottom fishing activities shall be subject to a prior assessment by the NEAFC Permanent Committee on Management and Science (PECMAS) and the International Council for the Exploration of the Sea (ICES).
- 2. Member States whose vessels wish to engage in exploratory bottom fishing shall gather data necessary for a prior assessment by PECMAS and ICES and submit by electronic means to the Commission the following information for the purpose of evaluating requests for exploratory fishing:
 - (a) a harvesting plan, which outlines the target species, proposed dates and areas and the type of bottom fishing gear to be used. Area and effort restrictions shall be considered to ensure that fishing occurs on a gradual basis in a limited geographical area;

6250/24 LO/lf 17 LIFE.2 **LIMITE EN**

- (b) a mitigation plan, including measures to prevent significant adverse impact to VMEs that may be encountered during fishing activities;
- (c) a catch monitoring plan, including recording and reporting of all species caught;
- (d) a system for catch recording and reporting allowing for a sufficiently detailed assessment of activity;
- (e) a fine-scale data collection plan on the distribution of intended tows and sets, to the extent practicable on a tow-by-tow and set-by-set basis;
- (f) a data collection plan to facilitate the identification of VMEs in the area where the fishing activities took place;
- (g) plans for the monitoring of bottom fishing, using gear monitoring technology, including cameras, if practicable;
- (h) data from seabed mapping programmes, echosounders and, if practicable, multibeam sounders, and other data relevant to the preliminary assessment of the risk of significant adverse impacts on VMEs; and
- (i) a preliminary assessment of the known and anticipated impacts of the proposed bottom fishing addressing, inter alia:
 - a harvesting plan including the type of fishing conducted or contemplated, including vessel and gear types, fishing areas, target and potential by-catch species, fishing effort levels and duration of fishing;
 - best available scientific and technical information on the current state of fishery resources and baseline information on the ecosystems, habitats and communities in the fishing area, against which future changes are to be compared;
 - iii. identification, description and mapping (geographical location and extent) ofVMEs known or likely to occur in the fishing area;

6250/24 LO/If 18
LIFE.2 LIMITE EN

- iv. identification, description and evaluation of the occurrence, character, scale and duration of likely impacts, including cumulative impacts of the proposed fishery on VMEs in the fishing area;
- v. data and methods used to identify, describe and assess the impacts of the activity, the identification of gaps in knowledge and an evaluation of uncertainties in the information presented in the assessment;
- vi. risk assessment of likely impacts caused by fishing operations to determine which impacts on VMEs are likely to have or imply significant adverse impacts; and
- vii. information contained in the mitigation plan concerning mitigation and management measures to be used to prevent significant adverse impacts on VMEs and the measures to be used to monitor the effects of fishing operations.

3. The flag Member State shall:

- (a) send the request for prior assessment of exploratory bottom fishing activities and the accompanying information to the Commission at least seven months prior to the proposed start of the fishing;
- (b) ensure that its fishing vessels participating in exploratory bottom fishing have an observer on board, who shall:
 - i. monitor any set for evidence of presence of VMEs and identify coral, sponges and other organisms to the lowest taxonomical level possible;
 - ii. record on data sheets the following information for identification of VMEs: vessel name, gear type, date, position (latitude/longitude), depth, species code, trip number, set number and the name of the observer; and
 - iii. collect, if required, representative samples from the entire catch and provide the samples to the relevant scientific body of the flag Member State.
- authorise the start of the exploratory bottom fishing only after the activities have been approved by NEAFC ; and

6250/24 LO/If 19 LIFE.2 **LIMITE EN**

- (d) provide a report of the results, *including relevant scientific data*, of the exploratory bottom fishing activities to ICES and the Commission, which shall forward it to the NEAFC Secretariat.
- 4. The Commission shall forward the request and the accompanying information to the NEAFC Secretariat without delay.
- 5. Masters of Union fishing vessels shall:
 - (a) commence the exploratory bottom fishing only after the activity has been approved by NEAFC and authorised by the flag Member State; and
 - (b) have a scientific observer on board during the exploratory bottom fishing activities.

Article 6

Other technical and conservation measures in the Regulatory Area

The technical measures and other conservation measures applicable in the Regulatory Area are set out in points 1 to 7 of Annex IV.

CHAPTER III CONTROL AND ENFORCEMENT MEASURES

SECTION 1 GENERAL PROVISIONS

Article 7

Designation of contact points

1. Member States shall designate contact points for receiving surveillance and inspection reports and data in accordance with Articles 17, 22, 23, 33(4) and 35(1), and a contact point for receiving notifications and issuing authorisations in accordance with Articles 28 and 29.

6250/24 LO/lf 20 LIFE.2 **LIMITE EN**

- 2. The designation of contact points shall include, as appropriate, the telephone number, email address, fax number and, where the NEAFC Scheme provides for the use of an online application on the NEAFC website, the name, organisation, job title, role within the organisation and individual email address.
- 3. Member States shall inform the Commission of their designated contact points referred to in paragraph 1 and any subsequent changes to the information referred to in paragraph 2 no later than fifteen days before those changes are applicable. The Commission shall promptly transmit the information to the NEAFC Secretariat.
- 4. Member States shall ensure that the designated contact points for receiving notifications and issuing authorisations in accordance with Articles 28 and 29 are available 24 hours a day, seven days a week.

SECTION 2

CONTROL MEASURES

Article 8

Control of notified and authorised Union fishing vessels

- 1. Member States shall send by electronic means to the Commission the information of all fishing vessels flying their flag and registered in the Union which they intend to authorise to conduct fishing activities in the Regulatory Area. This information shall be sent by 15 December each year for the following year or in any case before the vessel's entry into the Regulatory Area.
- 2. The information referred to in paragraph 1 and any changes thereof relating shall include the relevant data for notification, authorisation, withdrawal, limitation or suspension messages set out in Annex V.
- 3. The Commission shall promptly forward the information referred to in paragraph 1 to the NEAFC Secretariat.
- 4. Union fishing vessels shall not conduct fishing activities in the Regulatory Area under the remit of the Convention unless they are listed as NEAFC notified vessels and, in the case

6250/24 LO/lf 21 LIFE.2 **LIMITE EN** of fishing activities conducted on regulated resources, as vessels authorised to fish for those regulated resources.

- 5. A flag Member States shall:
 - (a) authorise fishing vessels flying its flag for fishing activities only where it is able to exercise effectively its flag State responsibilities in respect of such vessels;
 - (b) ensure that only authorised fishing vessels flying its flag conduct fishing activities on regulated resources;
 - (c) ensure that *notified and authorised* fishing vessels flying its flag comply with applicable recommendations adopted by NEAFC *and comply with the provisions of this Regulation*; and
 - (d) undertake to manage the number of authorised fishing vessels and their fishing effort commensurate to the fishing opportunities available to that Member State.
- 6. The following information on the lists of fishing vessels notified and authorised to fish in the Regulatory Area may be made publicly available on the NEAFC website:
 - (a) vessel name;
 - (b) IMO number or, if not applicable, other unique vessel identifier;
 - (c) flag State;
 - (d) external registration number (where available);
 - (e) international radio call sign;
 - (f) vessel type (where available);
 - (g) vessel tonnage;
 - (h) vessel length;
 - (i) vessel engine power; and
 - (i) authorised regulated resources, start date and end date of the authorisation.

6250/24 LO/If 22 LIFE.2 **LIMITE EN** 7. Unless otherwise provided, Union research vessels carrying out scientific research on fishery resources in the Regulatory Area shall not be bound by conservation and control measures pertaining to fishing in the Regulatory Area, except for research vessels marketing all or part of the catch obtained during research activities in the Regulatory Area. Such research vessels marketing all or part of the catch shall be notified in accordance with paragraph 1 and comply with the obligations on recording and reporting requirements applicable to Union fishing vessels.

Article 9

Vessel requirements

- 1. Union fishing vessels shall be marked in such a way that they can be readily identified in accordance with Article 6 of Commission Implementing Regulation (EU) 404/2011²⁹.
- 2. In addition to the requirements established in Article 7(1) of Implementing Regulation (EU) 404/2011, Union fishing vessels shall carry on board documents issued by the appropriate certifying authority of the flag Member State in which it is registered showing at least the following data elements:
 - (a) vessel name:
 - (b) the letter(s) of the port or district in which it is registered, and the number(s) under which it is registered;
 - (c) its international radio call sign;
 - (d) IMO number if subject to IMO Resolution A.1078(28) or, if not applicable, other unique vessel identifier;
 - (e) the names and addresses of the owner and, where relevant, the charterer;
 - (f) vessel length; and

6250/24 LO/lf 23 LIFE.2 **LIMITE EN**

Commission Implementing Regulation (EU) No 404/2011 of 8 April 2011 laying down detailed rules for the implementation of Council Regulation (EC) No 1224/2009 establishing a Community control system for ensuring compliance with the rules of the Common Fisheries Policy (OJ L 112 30.4.2011, p. 1).

- engine power, in kW/horsepower. (g)
- 3. The documents referred to in Article 7(2) and (3) of Implementing Regulation (EU) 404/2011 shall be checked at regular intervals by the competent authority of the flag Member State.

Article 10

Marking of gear

- 1. Fishing gear used by Union fishing vessels in the Regulatory Area shall be marked in accordance with Articles 8 to 17 of Regulation (EU) 404/2011 and generally accepted international standards, in particular the 1967 Convention on Conduct of Fishing Operations in the North Atlantic.
- 2. It shall be prohibited to deploy fishing gear that is not marked, if marking is required, or if the marking *does not meet* the requirements referred to in paragraph 1. NEAFC fisheries inspectors may remove and dispose of a fishing gear with non-compliant marking, as well as fish that are found in the gear.

Article 11

Waste from fishing vessels and retrieval of lost gear

- 1. Masters of Union fishing vessels are prohibited from deliberately abandoning or discarding fishing gear and from discharging waste from ships as defined in Directive (EU) 2019/883 of the European Parliament and of the Council³⁰ into the sea, in accordance with MARPOL Annex V on Regulations for the Prevention of Pollution by Garbage from Ships.
- 1a. Any deliberate abandonment or discarding of fishing gear, and any discharge of waste from ships as described in paragraph 1 above shall be the responsibility of the master.
- 2. Union fishing vessels shall notify the competent authorities of their flag Member State within 24 hours about the required information referred to in Article 14(7) and 48 of

6250/24 LO/lf LIFE.2 LIMITE EN

24

³⁰ Directive (EU) 2019/883 of the European Parliament and of the Council of 17 April 2019 on port reception facilities for the delivery of waste from ships, amending Directive 2010/65/EU and repealing Directive 2000/59/EC (OJ L 151, 7.6.2019, p. 116).

Council Regulation (EC) 1224/2009 in those cases where the lost gear cannot be retrieved:

- (a) the call sign of the vessel;
- (b) the quantity of lost gear; and
- (c) if the vessel has tried to retrieve the gear or not.
- 3. The Member State shall without delay notify the information referred to in paragraph 2 and Article 48 of Regulation 1224/2009 to the Commission, which shall transmit it to the NEAFC Secretariat.
- 4. Member States shall undertake to retrieve on a regular basis lost fixed gears belonging to vessels flying their flag. If gear is retrieved that has not been reported as lost, the Member State or other Contracting Party that retrieved the gear may recover the cost from the master of the vessel that has lost the gear.

Article 12

Labelling of frozen fish

When frozen, all fish caught in the Convention Area shall be identified with a clearly legible label or stamp. The label or stamp shall be placed at the time of stowage on each box or block of frozen fish and shall indicate the 3-alpha FAO code of the species, production date in numerals, the ICES sub-area and division where the catch was taken and the name of the vessel which caught the fish.

6250/24 LO/lf 25 LIFE.2 **LIMITE EN**

SECTION 3

MONITORING OF FISHERIES

Article 13

Recording of catch and fishing effort

- 1. Masters of Union fishing vessels engaged in fishing activities in the Regulatory Area shall keep an electronic fishing logbook.
- 2. The electronic fishing logbook data *transmitted* by the master and stored at the FMC shall be considered as the official data. These data and any changes thereof shall be notified to the NEAFC Secretariat by the FMC without delay.
- 3. Masters of Union fishing vessels engaged in fishing activities which *process and/or* freeze their catch shall in addition:
 - (a) record their cumulative production by species and product form in a production logbook in accordance with Annex VI; and
 - (b) stow in the hold all processed catch in such a way that the location of each species can be identified from a stowage plan maintained on board the fishing vessel in accordance with the following requirements:
 - processed catches shall be stowed and marked in such a way that the same species, product categories and quantities can be identified when stowed in different parts in the hold;
 - ii. the stowage plan shall show the location of the products in the holds as well as the quantities of the products on board stated in kg and be updated every day for the preceding day reckoned from 00:00 hours until 24:00 hours (UTC); and
 - iii. the list of codes of product form, type of packing, *type of container* and type of *processing* shall be in accordance with *Annex VIa*.
- 4. Union fishing vessels with frozen catch on board of fishery resources caught in the Convention Area by more than one fishing vessel may stow the fish from each vessel in

6250/24 LO/lf 26 LIFE.2 **LIMITE EN** more than one part of the hold, provided that the fish from each donor vessel is clearly separate (for example by plastic, plywood, netting etc.) from fish caught by other fishing vessels. All catches taken inside the Convention Area shall be stowed separately from all catches taken outside that area.

- 5. The recordings in the electronic fishing logbook shall be available for inspectors on board the fishing vessel for a period of at least 12 months.
- All recorded date and time elements shall be indicated in UTC time. Coordinates shall be reported in Decimal Degrees to three decimal places using the WGS84 coordinate reference system.
- 7. The master of the fishing vessel shall be responsible for ensuring that the quantities recorded in accordance with this Article correspond accurately to the quantities kept on board.

Article 14

Communication of fishing activities

- 1. Masters of Union fishing vessels shall:
 - (a) transmit the electronic fishing logbook data by electronic means to their FMC, including at a minimum the data set out in Annex VII including all catches when the vessel engaged in fishing activities for fishery resources;
 - (b) send a prior notification of entry before entering the Regulatory Area no *earlier* than 12 hours and *no later than* 2 hours in advance of each entry into the Regulatory Area, indicating the start of the fishing trip and including the information on catch retained on board prior to entering the Regulatory Area;
 - (c) transmit a correction report for the prior notification of entry before entering the Regulatory Area to update the information on catch retained on board, date and time and position at the time of the transmission, if the fishing vessel has engaged in fishing activities after sending the prior notification of entry and before entering the Regulatory Area;

6250/24 LO/lf 27 LIFE.2 **LIMITE EN**

- (d) record daily all data for all fishing operations in the electronic fishing logbook and submit a fishing operation declaration to the FMC at least daily and no later than 23:59 UTC. On days where no fishing operations have been conducted or no catches have been taken a nil report shall be transmitted. Data for fishing operations may be reported per haul or as daily information. Each transmission of the electronic fishing logbook shall include information on the catch that has been taken in the Regulatory Area since the last communication of catches;
- (e) record and transmit a separate report for each gear, if the fishing vessel used more than one type of gear on the same day;
- (f) record all fishing operations within the Regulatory Area in the electronic fishing logbook and transmit the data to the FMC before exiting the Regulatory Area or on receipt of a notification of inspection in the Regulatory Area;
- (g) transmit to the FMC a prior notification of exit before exiting the Regulatory Area no *earlier* than 8 hours and *no later than* 2 hours in advance of each exit, including the total quantity on board by species; and
- (h) transmit a correction report for the prior notification of exit before leaving the Regulatory Area to update the information on catch on board, date and time and exit position, if the fishing vessel has engaged in fishing activities after sending the prior notification of exit report and before exiting the Regulatory Area. In addition, the master shall record these fishing activities in the electronic fishing logbook and transmit the information to the FMC before submitting the correction to the prior notification of exit.
- 2. Masters of Union fishing vessels shall be prohibited from:
 - (a) cancelling a prior notification of entry report after entering the Regulatory Area;
 - (b) cancelling a prior notification of exit report after leaving the Regulatory Area;
 - (c) cancelling a prior notification more than once;
 - (d) sending a new prior notification outside the time limits given in paragraph 1(b) and (g); and

6250/24 LO/lf 28 LIFE.2 **LIMITE EN**

- (e) correcting data recorded in the electronic fishing logbook after 12:00 UTC of the day after the reported fishing operations were finalised, or after leaving the Regulatory Area.
- 3. The FMC may accept corrections outside of given time limits, in accordance with Article 17(7).
- 4. The FMC shall ensure that:
 - (a) data recorded in the electronic fishing logbook is corrected only in cases allowed for in this Regulation; and
 - (b) that all corrections and cancellations are recorded and visible for inspection purposes.
- 5. The information on catches referred to in this Article shall be given in kilograms live weight.

Article 15

Communication and regulation of transhipments at sea

- 1. Masters of Union fishing vessels engaged in transhipment operations at sea of fishery resources caught in the Regulatory Area , regardless of the area where the transhipment at sea takes place, and transhipment operations that take place within the Regulatory Area of fisheries resources caught outside the Regulatory Area, shall comply with the following conditions:
 - (a) communicate reports of transhipments in accordance with the specification and format set out in Annex VII by electronic means to their FMC. These reports shall include the quantities on-loaded and off-loaded for each transhipment. The master of a Union donor fishing vessels shall transmit a donor transhipment notification report at least 24 hours in advance of the *start of the* transhipment. The master of a Union receiver fishing vessel shall make a receiver transhipment declaration report no later than 1 hour after *the end of the* transhipment. The reports shall include the date, time, geographical position of the planned transhipment and total round weight by

6250/24 LO/lf 29 LIFE.2 **LIMITE EN**

- species to be off-loaded or which have been on-loaded in kilograms and the identification of vessels transhipped to or from, respectively;
- (b) transhipment operations may only commence after the authorisations have been given by the flag *Member State or* Contracting Party of the receiving vessel. In the case of EU receiver vessels, the flag Member State shall transmit the authorisation to tranship without delay to the NEAFC Secretariat with the Commission and EFCA in copy; and
- (c) without prejudice to the provisions in Section 5, subsequent to having been involved in a transhipment operation at sea involving fishery resources caught in the Regulatory Area, or in a transhipment operation in the Regulatory Area of fisheries resources caught outside the Regulatory Area, the master of a Union receiver fishing vessel shall send a port of landing notification report in the format set out in Annex VII, indicating the total catch onboard, total weight to be landed, the name of port and the date and time of landing, at least 24 hours in advance of the start of any landing, regardless of whether the landing is to take place in a port inside or outside the Convention Area
- 2. It shall be prohibited to correct the donor transhipment notification report, but such a report may be cancelled before the commencement of the transhipment operation. If a donor transhipment notification report is cancelled and a new one is sent, the time limits specified in paragraph 1(a) shall apply.
- 3. It shall be prohibited to correct the port of landing notification report, but such a report may be cancelled. If a port of landing notification is cancelled and a new one is sent, the time limits specified in paragraph *1*, *point* (*c*), shall apply.
- 4. The information in the reports referred to in paragraph 1 shall be expressed in kilograms live weight.
- 5. Masters of Union fishing vessels shall not engage in transhipment or joint fishing operations with vessels of non-Contracting Parties which have not been granted the status of active cooperating non-Contracting Parties.

6250/24 LO/If 30 LIFE.2 **LIMITE EN** 6. Masters of Union fishing vessels engaged in transhipment operations which on-load quantities on board shall not engage in any other fishing activity, including joint fishing operations, during the same trip.

Article 16

Vessel monitoring system

- 1. Member States shall:
 - (a) establish and operate an FMC in accordance with Articles 9 and 9a of Regulation
 (EC) 1224/2009 and provide for back-up and recovery procedures in case of system failures;
 - (b) implement a VMS for its fishing vessels which conduct fishing activities, or plan to conduct fishing activities in the Regulatory Area;
 - (c) require their fishing vessels conducting fishing activities in the Regulatory Area to be equipped with an autonomous system able to automatically transmit messages to the FMC, allowing a continuous tracking of the position of the fishing vessel;
 - (d) ensure that the autonomous system enables a fishing vessel to communicate by satellite to the FMC reports including the following information:
 - i. the vessel identification;
 - ii. the most recent geographical position of the vessel (longitude, latitude) with a position error which shall be less than 500 metres, with a confidence interval of 99%;
 - iii. the date and time of the fixing of said position of the vessel; and
 - iv. the speed and course at the time of fixing of said position of the vessel.
 - (e) transmit to the NEAFC Secretariat the position reports *as soon as they are received* for vessels flying their flag upon entering into or exiting from the Regulatory Area and at least once every hour when operating in the Regulatory Area;

6250/24 LO/If 31 LIFE.2 **LIMITE EN**

- (f) cooperate with the Commission, EFCA and the NEAFC Secretariat in order to maintain a database delimiting the Regulatory Area suitable for importing coordinates directly into a Geographic Information System. Changes to these coordinates shall be notified to the NEAFC Secretariat without delay in a computer readable form in accordance with the procedures described in Annex VIII with the Commission and EFCA in copy. The coordinates shall be without prejudice to each Member State's position concerning the delimitation of sea areas under their sovereignty and jurisdiction;
- (g) ensure that the data received from its fishing vessels' *VMS* are recorded in a computer readable form and stored for at least three years; and
- (h) in respect of bottom fishing in the Regulatory Area:
 - implement an automatic system able to monitor and detect possible bottom
 fishing in areas outside the existing bottom fishing areas, and possible fishing
 inside closed bottom fishing areas; and
 - ii. ensure that delimitations of closed bottom fishing areas are installed *and up to date* in their VMS.
- 2. Masters of Union fishing vessels shall ensure that the satellite tracking devices are fully operational at all times and that the information in paragraph 1 is transmitted to the FMC. In the event of a technical failure or non-operation of the satellite tracking device fitted on board a fishing vessel, the device shall be repaired or replaced within one month of that event. After this period, it shall be prohibited to commence a fishing trip with a defective satellite tracking device. Where a device stops functioning and a fishing trip lasts more than one month, the repair or the replacement has to take place as soon as the vessel enters a port, and the fishing vessel shall not be authorised to continue or commence a fishing trip without the satellite tracking device having been repaired or replaced.
- 3. The master of a fishing vessel with a defective VMS tracking device shall communicate, at least every 4 hours, reports containing the information in paragraph 1(d) to the FMC in accordance with the format set out in Annex IX.

6250/24 LO/If 32 LIFE.2 **LIMITE EN**

Communication to the NEAFC Secretariat

- 1. Member States shall use an electronic reporting system to transmit without delay the reports and information to the NEAFC Secretariat with the Commission and EFCA in copy, implementing:
 - (a) the Fishing Activity Domain XML Schema Definition based on the UN/FLUX P1000-3 standard compliant with the FLUX Fishing Activities Implementation Document adopted by NEAFC and notified by the Commission, to exchange fishing logbook data, prior notification data, transhipment declaration data, and landing declaration data referred to in Articles 14 and 15;
 - (b) the Vessel Position Domain XML Schema Definition based on the UN/FLUX P1000-7 standard compliant with the FLUX Vessel Position Implementation Document adopted by NEAFC and notified by the Commission, to report VMS data referred to in Article 16; and
 - (c) data exchange formats and data communication systems compliant with the rules set out in Annex X.
- 2. In the event of technical malfunction, reports shall be transmitted to the NEAFC Secretariat within 24 hours of receipt or as otherwise agreed with the NEAFC Secretariat, in accordance with the technical specifications in the Business Continuity Guidelines in the NEAFC Information Security Management System.
- 3. Masters of Union fishing vessels shall fulfil the reporting requirements set out in Article 14, Article 15 and Article 16(2) and (3). Fishing activity reports referred to in Article 14 and 15 can only be considered accepted if a positive acknowledgment from the NEAFC Secretariat is received. The flag Member State FMC shall without delay inform the master of the fishing vessel of the status of the report received by the NEAFC Secretariat.
- 4. The master of a Union fishing vessel who has not received a positive acknowledgment on a fishing activity report from the NEAFC Secretariat shall immediately make appropriate amendments and resubmit the fishing activity report to the flag FMC. If the master still does not receive a positive acknowledgment, or if it is no longer possible to amend or

resubmit fishing activity reports due to time limits, the master shall contact the flag Member State FMC to receive the necessary guidance on follow-up procedures, to ensure that the data referred to in Articles 14 and 15 is submitted.

- 5. In the event of equipment failures or transmission failures preventing the correct submission of fishing activity reports, the master of a Union fishing vessel shall immediately notify the flag Member State FMC about problems influencing the data exchanges and, as appropriate, inform the flag Member State FMC of any actions taken to resolve the failure. The FMC shall communicate the necessary follow-up procedures to the master to ensure that the data referred to in Articles 14 and 15 is submitted, if necessary, by using alternative means.
- 6. Union fishing vessels shall be equipped with an electronic recording and reporting system on board, fully operational at all times. In the event of a technical malfunction of the electronic recording and reporting system on board a Union fishing vessel:
 - (a) the system shall be repaired or replaced within one month and as soon as the fishing vessel enters a port, whichever is the earlier; and
 - (b) the fishing vessel shall not be authorised to leave port to commence fishing without the system having been repaired or replaced.
- 7. The FMC may, as a fall-back procedure and after individual evaluation and validation, accept reports outside of time limits, correct or manually create reports. In all these cases, the FMC shall use the FMC marking set out in Annex XI when communicating reports and information to the NEAFC Secretariat. The FMC marking shall be part of the agreed fallback procedures and shall be used in situations where the master of the vessel is not able to comply with the reporting requirements, either due to technical problems on board the vessel or communication problems between the vessel and its FMC. The FMC marking may also be used in situations where communication problems between the FMC and the NEAFC Secretariat delay the data exchanges. The FMC marking will indicate that the FMC has assisted the fishing vessel by handling the report on behalf of the master, after individual evaluation and validation of a report.

- 8. Member States, EFCA and the Commission may request the NEAFC Secretariat a return message every time an electronic transmission of a report or message is transmitted in the format specified in Annex X.
- 9. All reports and messages communicated pursuant to Articles 14, 15 and 16 shall be treated in a confidential manner.

Article 18

Global reporting of catch and fishing effort

- 1. In accordance with Article 33(2) of Regulation (EC) 1224/2009, each Member State shall inform the Commission by computer transmission before the 15th day of each month of the quantities of fishery resources caught by vessels flying their flag during the preceding month in the Regulatory Area, in areas under the national fisheries jurisdiction of third countries and in Union waters of the Convention Area.
- 2. The Commission shall compile the data referred to in paragraph 1 for all Member States and forward to the NEAFC Secretariat the Union provisional monthly statistics of catches in accordance with the requirements approved by NEAFC.

SECTION 4

JOINT INSPECTION AND SURVEILLANCE

Article 19

General provisions for inspections and surveillance

1. EFCA shall coordinate the inspection and surveillance activities for the Union under the scope of the NEAFC Scheme, including the activities under the Port State Control measures referred to in Section 5. It may draw up, in consultation with the Member States concerned and the Commission, a joint deployment plan referred to in Article 2 of Regulation (EU) 2019/473 for the Union participation in the NEAFC Scheme for the following year.

6250/24 LO/lf 35 LIFE.2 **LIMITE EN**

- 2. The Member States whose fishing vessels are engaged in fishing activities in the Regulatory Area shall adopt the necessary measures to facilitate the implementation of the NEAFC Scheme, particularly with regard to the human and material resources required and the periods and zones in which these resources are to be deployed.
- 3. If, at any time more than 10 Union fishing vessels are engaged in fishing activities carried out in respect of regulated resources in the Regulatory Area, EFCA and the Member States concerned shall ensure that an inspection vessel is present during that time in the Regulatory Area, or that an agreement has been concluded with another Contracting Party to cooperate and jointly operate an inspection vessel.
- 4. Member States *and EFCA* shall ensure that the inspections are carried out in a non-discriminatory manner and in accordance with the NEAFC Scheme. The number of inspections shall be based upon fleet size and by taking into account the time spent in the Regulatory Area. Inspections shall ensure equal treatment of all Contracting Parties with fishing vessels operating in the Regulatory Area.

Article 20

NEAFC inspectors

- 1. Member States whose fishing vessels are authorised to fish in the Regulatory Area shall assign inspectors to the NEAFC Scheme to carry out inspection and surveillance activities (NEAFC inspectors).
- 2. Member State shall issue a special identity document to each NEAFC inspector in accordance with the format set out in Annex XII.
- 3. Each NEAFC inspector shall carry and produce the special identity document when boarding a fishing vessel.
- 4. NEAFC inspectors shall avoid the use of force except in the case of legitimate self-defence. When carrying out inspections on board fishing vessels, NEAFC inspectors shall not carry fire-arms.

6250/24 LO/If 36
LIFE.2 **LIMITE EN**

- 5. NEAFC inspectors shall avoid causing any inconvenience to the fishing vessel or interfering with its activities and the catch retained on board, except when and to the extent necessary to carry out their duties.
- 6. Member States shall ensure that NEAFC inspectors from another Contracting Party are permitted to carry out inspections on board fishing vessels flying their flag.

Means of control and inspection

- Member States shall make available to their NEAFC inspectors adequate means to enable them to carry out their surveillance and inspection tasks and assign inspection vessels and aircrafts to the Scheme.
- 2. By 1 December each year, Member States shall notify EFCA the following information:
 - (a) the names and unique numbers of the NEAFC inspectors, including their e-mail address; and
 - (b) the inspection vessels, as well as the types of aircraft and their identification details (registration number, name, radio call-sign and e-mail addresses) assigned to the NEAFC Scheme during that year.
- 3. By 1 January each year, EFCA shall compile and send the information referred to in paragraph 2 to the NEAFC Secretariat with the Commission in copy.
- 4. Member States shall notify any changes in the information referred to in paragraph 2 to EFCA, which in turn shall notify the NEAFC Secretariat with the Commission in copy.
- 5. The information referred to in paragraph 2 and 4 shall be provided by electronic means in accordance with the formats set out in Annex XIII.
- 6. Inspection vessels assigned to the NEAFC Scheme and carrying NEAFC inspectors, as well as the boarding craft deployed by that vessel, shall display the NEAFC inspection signal as illustrated in Annex XIV. Aircrafts assigned to the NEAFC Scheme shall have their international radio call sign clearly displayed.

6250/24 LO/If 37 LIFE.2 **LIMITE EN**

- 7. Member States and EFCA shall notify the deployment of their inspection vessels and aircrafts assigned to the NEAFC Scheme to the NEAFC Secretariat through the secure part of the NEAFC website or as set out in Annex XV.
- 8. Member States shall also notify the information referred to in paragraph 7 to EFCA, which shall coordinate all Union deployments and keep a record of the date and hour of the start and termination of duties of inspection vessels and aircrafts assigned to the Scheme.

Surveillance procedures

- 1. Surveillance shall be based on sightings carried out by NEAFC inspectors visually or by other means of surveillance from a vessel or aircraft assigned to the NEAFC Scheme.
- 2. NEAFC inspectors shall complete the surveillance report and submit a copy to EFCA.
- 3. The inspecting Member State *and/or* EFCA shall forward without delay the data from each surveillance report by electronic transmission in a sighting report with a format in accordance with Annex XVI to the *flag Member State or* Contracting Party of the fishing vessel concerned and to the NEAFC Secretariat, with EFCA in copy. Any images captured during the surveillance shall be forwarded upon request to *flag Member State or* the Contracting Party of the fishing vessel concerned.

Article 23

Inspection procedures at sea

- 1. NEAFC inspectors shall not board any fishing vessel without transmitting prior notice by radio to that vessel or without giving that vessel the appropriate signal using the International Code of Signals, including the identity of the inspection platform. However, it shall not be necessary for such notice to be acknowledged as received.
- 2. NEAFC inspectors shall have the authority to examine all relevant areas, decks and rooms of the fishing vessel, catch (whether processed or not), nets or other gears, equipment and any relevant documents they deem necessary to verify compliance with the conservation

6250/24 LO/If 38
LIFE.2 LIMITE EN

- and management measures adopted by NEAFC and to question the master or a person designated by the master.
- 3. The fishing vessel to be boarded shall not be required to stop or manoeuvre when fishing, shooting or hauling. The NEAFC inspectors may order that the hauling of the fishing gear be interrupted or delayed until they have boarded the fishing vessel provided that such order is transmitted within 30 minutes after the fishing vessel has received the prior notice referred to in paragraph 1.
- 4. NEAFC inspectors may instruct a fishing vessel to delay its entry into or exit from the Regulatory Area for up to 6 hours from the time of transmission by the fishing vessel of the reports referred to in Article 14(1)(b) and (g).
- 5. The duration of an inspection shall not exceed 4 hours, or the time it takes to haul in the net and to inspect the net and the catch, whichever is longer. However, where an infringement is reported, the NEAFC inspectors may stay on board for the time necessary for the completion of measures provided for in Article 34(1)(b).
- 6. In special circumstances relating to the size of a fishing vessel and the quantities of fish retained on board, the duration of the inspection may exceed the limits laid down in paragraph 5. In such a situation, NEAFC inspectors shall under no circumstances stay on board of the fishing vessel longer than the time required to complete the inspection. The reasons for exceeding the limit stipulated in paragraph 5 shall be recorded in the inspection report.
- 7. No more than *four* NEAFC inspectors shall board a fishing vessel of another Contracting Party.
- 8. In carrying out their inspection, the NEAFC inspectors may request the master to provide any assistance which is required.
- 9. NEAFC inspectors shall not interfere with the master's ability to communicate with the authorities of the flag State during the boarding and inspection.
- 10. Inspection platforms shall manoeuvre at a safe distance from the fishing vessels in accordance with good seamanship.

6250/24 LO/If 39 LIFE.2 **LIMITE EN**

- 11. NEAFC inspectors shall document each inspection by completing an inspection report in the format established in Annex XVII. The inspection report may be commented upon by the master and shall be signed by the NEAFC inspectors at the end of the inspection.

 NEAFC inspectors shall provide the master of the fishing vessel with a copy of the inspection report.
- 12. NEAFC inspectors shall transmit without delay a copy of each inspection report to EFCA and promptly upload the information of the inspection report into the secure part of the NEAFC website. The original or a certified copy of each inspection report shall be forwarded upon request to the *flag Member State or* Contracting Party of the inspected vessel.

Obligations of the master of Union fishing vessels during an inspection at sea

The master of a Union fishing vessel shall:

- (a) permit the inspection by duly notified NEAFC inspectors regardless of the Contracting Party that notified the inspectors;
- (b) facilitate prompt and safe boarding and disembarkation of NEAFC inspectors by providing a boarding ladder constructed and used as described in Annex XVIII;
- (c) if a mechanical hoist is provided, ensure that its ancillary equipment is of a type approved by the competent authorities. It shall be of such design and construction as to ensure that the inspectors can be embarked and disembarked in a safe manner including a safe access from the hoist to the deck and vice versa. A boarding ladder complying with the provisions in Annex XVIII shall be kept on deck adjacent to the hoist and available for immediate use;
- (d) cooperate with and assist in the inspection of the fishing vessel conducted pursuant to this Regulation and not obstruct, intimidate or interfere with the NEAFC inspectors in the performance of their duties and ensure their safety;
- (e) allow the NEAFC inspectors to communicate with the authorities of the flag State and the inspecting Contracting Party;

6250/24 LO/lf 40 LIFE.2 **LIMITE EN**

- (f) provide access to any areas, decks and rooms of the fishing vessel, catch (whether processed or not), nets or other gears, equipment and any information or documents which the inspector deems necessary in accordance with Article 23(2);
- (g) provide copies of documents as required by the NEAFC inspectors; and
- (h) provide the NEAFC inspectors with reasonable facilities, including, where appropriate, food and accommodation when they remain on board the vessel in accordance with Article 37(3).

SECTION 5

PORT STATE CONTROL OF CONTRACTING PARTIES' THIRD COUNTRY FISHING VESSELS

Article 25

Scope

The provisions set out in this Section apply to the use of ports of Member States by fishing vessels carrying on board fishery resources, caught in the Convention Area by fishing vessels flying the flag of another Contracting Party, that have not been previously landed or transhipped at a port. The provisions in this Section also apply to masters of Union fishing vessels or their representative intending to call a port of another Contracting Party carrying on board fisheries resources caught in the Convention Area and that have not been previously landed or transhipped at a port.

Article 26

Application of the FAO Agreement on Port State Measures

1. The provisions of the 2009 FAO Agreement on Port State Measures to Prevent, Deter and Eliminate Illegal, Unreported and Unregulated Fishing³¹ (the FAO PSMA) shall apply

6250/24 LO/lf 41 LIFE.2 **LIMITE EN**

Council Decision (2011/443/EU) of 20 June 2011 on the approval, on behalf of the European Union, of the Agreement on Port State Measures to Prevent, Deter and Eliminate Illegal, Unreported and Unregulated Fishing Agreement on Port State Measures to Prevent,

mutatis mutandis as a minimum standard for the Port State Control of fishing vessels referred to in Article 25, without prejudice to additional provisions contained in this Section.

2. Member States shall cooperate in the effective implementation of the FAO PSMA and in the exchange of information relevant to the implementation of the Scheme referred to in this Section

Article 27

Designated ports

- 1. Member States shall designate and notify to the Commission the list of ports where vessels carrying on board fishery resources caught in the Convention Area by fishing vessels flying the flag of another Contracting Party and that have not been previously landed or transhipped at a port can land, tranship or make use of port services. The list shall include the information specified in Annex XIX and be sent to the Commission at least 15 days before it comes into force.
- 2. Any changes to the list shall be sent by the Member States to the Commission 15 days before the changes come into force.
- 3. The Commission shall notify the NEAFC Secretariat of those ports and of any changes to the list without delay.
- 4. Landing, transhipments and use of port services by fishing vessels referred to in Article 25 shall only be allowed in designated ports.

Article 28

Prior notification of entry into port

1. Masters of fishing vessels or their representatives carrying fish referred to in Article 25 intending to call into a Union port and masters of Union fishing vessels or their

Deter and Eliminate Illegal, Unreported and Unregulated Fishing (OJ L 191, 22.7.2011, p. 1).

6250/24 LO/lf 42 LIFE.2 **LIMITE EN** representatives carrying on board fishery resources caught in the Convention Area and intending to call into a port of another Contracting Party shall notify the competent authorities of the port State no later than 3 working days before the estimated time of arrival. Port Member States may establish another notification period, taking into account, in particular, the type of processing of the fish caught or the distance between the fishing grounds and its ports. In such a case, the port Member State shall without delay inform the Commission, which shall promptly notify the NEAFC Secretariat.

- 2. The prior notification referred to in paragraph 1 shall be made through the NEAFC website, by filling in the Port State Control (PSC) form provided for in Annex XX with Part A duly completed as follows:
 - (a) the form PSC 1 shall be used where the vessel is carrying its own catches;
 - (b) the form PSC 2 shall be used where the vessel has engaged in transhipment operations, providing the information separately for catches from each donor vessel.
- 3. If the NEAFC website is offline, the prior notification referred to in paragraph 1 shall be sent by email or a fax-based system.
- 4. The prior notification referred to in paragraph 1 may be cancelled by the sender by notifying the competent authorities of the port intended to be used by the master no later than 24 hours before the notified estimated time of arrival in that port. Port Member States may establish another notification period for cancellation. In such a case, the Member State shall without delay inform the Commission, which shall promptly notify the NEAFC Secretariat.
- 5. The competent authorities of the port Member State shall forward without delay a copy of the notifications referred to in paragraphs 1 and 3 to the NEAFC Secretariat, to the flag State of the fishing vessel and to the flag State or States of the donor vessels when the fishing vessel has engaged in transhipment operations.

Authorisation to land, tranship and for other use of ports

- 1. Port Member States shall ensure that, following a notification transmitted pursuant to Article 28, the flag State of the fishing vessel intending to land or tranship or, where the fishing vessel has engaged in transhipment operations outside a port, the flag State or States of the donor vessels complete Part B of the PSC form to confirm or otherwise, that:
 - (a) the fishing vessel which declared having caught the fish had sufficient quota for the species declared;
 - (b) the quantities of fish on board have been duly reported and taken into account for the calculation of any catch or effort limitations that may be applicable;
 - (c) the fishing vessels declared having caught the fish had authorisation to fish in the areas declared;
 - (d) the presence of the vessel in the area of catch declared has been verified according to VMS data.
- 2. The master of the fishing vessel shall not commence the landing or transhipment operations or make use of port services before authorisation has been given by the competent authorities of the port Member State by duly completing Part C of the PSC form through the NEAFC website, and the estimated time of arrival reported in the prior notification (PSC1 or PSC2) has expired. Such authorisation shall only be given if the confirmation from the flag State referred to in paragraph 1 has been received. However, landing, transhipment operations and the use of other port services may commence prior to estimated time of arrival with permission from the competent authorities of the port State.
- 3. By way of derogation from paragraph 2, the port Member State may authorise all or part of a landing in the absence of the confirmation from the flag State referred to in paragraph 1, subject to the following conditions:
 - (a) the fish concerned shall be kept in storage under the control of the competent authorities; and

- (b) the fish concerned shall only be released to be sold, taken over or transported once the confirmation referred to in paragraph 1 has been received; and
- (c) if the confirmation has not been received within 14 days of the landing, the competent authorities of the port Member State may confiscate and dispose of the fish in accordance with national rules.
- 4. Landing, transhipment and other use of port services shall not be authorised if the port Member State receives clear evidence that the catch on board was taken in contravention of applicable requirements of a Contracting Party in respect of areas under its national jurisdiction.
- 5. The competent authorities of the port Member State shall without delay notify their decision on whether or not an authorisation for landing, transhipment or other use of port services have been granted to the master of the vessel or the representative of the master, to the flag State of the vessel and to the NEAFC Secretariat by completing as appropriate Part C of the PSC form.

NEAFC port inspectors and officials

- 1. Inspections shall be conducted by authorised Member State officials knowledgeable of Recommendations established under the Convention.
- 2. Subject to the agreement of the port Member State, the Commission may invite inspectors of other NEAFC Contracting Parties to accompany the port Member State inspectors and observe the inspection.
- 3. By 1 December each year, port Member States shall notify EFCA with the following information:
 - (a) the names and details of the NEAFC port inspectors authorised to carry out inspections under the scope of the NEAFC Port State Control Scheme in accordance with the format of Annex XIII;

6250/24 LO/lf 45 LIFE.2 **LIMITE EN**

- (b) the names and details of the officials authorising landings, transhipments and the use of other port services.
- 4. By 1 January each year, EFCA shall compile and send the information referred to in paragraph 3 to the NEAFC Secretariat with the Commission in copy.
- 5. Member States shall notify any changes in the lists referred to in paragraph 3 to EFCA, which in turn shall forward them without delay to the NEAFC Secretariat with the Commission in copy.

Port inspections

- 1. In the context of the joint inspection and surveillance Scheme referred to in Article 19(1), Member States shall ensure that port inspections of fishing vessels under the scope of Article 25 are based on a harmonised risk assessment methodology established in cooperation with and under the coordination of EFCA, taking into consideration the general guidelines outlined in Annex XXI.
- 2. For risk assessment and, as appropriate, inspection, following a prior notification referred to in Article 28, Member States shall ensure that NEAFC port inspectors shall assess the electronic fishing logbook and VMS data regarding all fishing activities inside the Regulatory Area sent by that vessel to the NEAFC Secretariat for a period of one year prior to the planned landing. In case of transhipment, the data of the donor vessels shall also be assessed.
- 3. For each year, each Member State shall carry out inspections of at least 5 % of landings or transhipments of fresh fish and at least 7.5 % of frozen fish in its ports subject to Article 25. The inspection of a fishing vessel landing or transhipping both fresh and frozen catches shall be counted against the benchmarks for both fresh and frozen fish.
- 4. Member States shall ensure that inspections shall be conducted in a fair, transparent and non-discriminatory manner and shall not constitute harassment of operators of any fishing vessel.
- 5. Member States shall ensure within the inspection procedures that the inspectors shall:

6250/24 LO/lf 46
LIFE.2 **LIMITE EN**

- (aa) carry and present an appropriate identity document to the master of the fishing vessel at the earliest opportunity during an inspection;
- (a) examine all relevant areas of the vessel in order to verify compliance with the relevant conservation and management measures;
- (b) make all possible efforts to avoid delaying a vessel unduly, to ensure that the vessel suffers the minimum interference and inconvenience and to avoid the degradation of the quality of the fish;
- (c) not interfere with the master's ability to communicate with the authorities of the flag State;
- (d) verify that the vessel identification documentation on board and information relating to the owner of the vessel is true, complete and correct, including through appropriate contacts with the flag state or international records of vessels if necessary;
- (e) verify that the vessel's flag and markings (e.g. name, external registration number, IMO number, international radio call sign and other markings, main dimensions) are consistent with information contained in the documentation;
- (f) verify that the authorisations for fishing and fishing-related activities are true, complete, correct and consistent with the information provided in accordance with Article 28;
- (g) review all other relevant documentation and records held on board, including those in electronic format and VMS data from the flag State or relevant regional fisheries management organisations. Relevant documentation may include logbooks, catch, transhipment and trade documents, crew lists, stowage plans and drawings, descriptions of fish holds, and documents required pursuant to the Convention on International Trade in Endangered Species of Wild Fauna and Flora³²;

Council Decision (EU) 2015/451 of 6 March 2015 concerning the accession of the European Union to the Convention on International Trade in Endangered Species of Wild Fauna and Flora (CITES) (OJ L 75, 19.3.2015, p. 1).

- (h) examine all relevant fishing gear on board, including any gear stowed out of sight as well as related devices, and verify that they are in conformity with the conditions of the authorisations. The fishing gear shall also be checked to ensure that features such as the mesh and twine size, devices and attachments, dimensions and configuration of nets, pots, dredges, hook sizes and numbers are in conformity with applicable regulations and that the markings correspond to those authorised for the vessel;
- (i) determine whether the fish on board were harvested in accordance with the applicable authorisations;
- (j) monitor the entire discharge or transhipment and cross-check between the quantities by species recorded in the prior notice of landing and the quantities by species landed or transhipped;
- (k) examine the fish, including by sampling, to determine their quantity and composition. In doing so, inspectors may open containers where the fish have been pre-packed and move the catch or containers to ascertain the integrity of fish holds. Such examination may include inspections of product type and determination of nominal weight;
- (l) when the landing or transhipment is completed, verify and note the quantities by species of fish remaining on board;
- (m) evaluate whether there is clear evidence for believing that a vessel has engaged in illegal, unreported or unregulated fishing or fishing-related activities in support of such fishing;
- (n) provide the master of the vessel with the report containing the result of the inspection, including possible measures that could be taken, to be signed by the inspector and the master. The master's signature on the report shall serve only as acknowledgment of the receipt of a copy of the report. The master shall be given the opportunity to add any comments or objection to the report, and, as appropriate, to contact the relevant authorities of the flag state, in particular where the master has serious difficulties in understanding the content of the report; and
- (o) arrange, where necessary and possible, for the translation of relevant documentation.

6250/24 LO/lf 48 LIFE.2 **LIMITE EN**

- 6. Member States shall facilitate communication with the master or senior crew members of the vessel, including, where possible and where needed, by ensuring that the inspector is accompanied by an interpreter.
- 7. This Article shall apply in addition to the rules on inspection procedures set out in Article 10 of Council Regulation (EC) No 1005/2008.

Obligations of operators during port inspections

- 1. This Article applies in addition to the general obligations established in Article 75 of *Regulation (EC) No 1224/2009 and Article* 113 of Implementing Regulation (EU) 404/2011.
- 2. The master of a fishing vessel which is being inspected or, where relevant, the representative of the master, shall comply with the obligations established in Article 75 of *Regulation (EC) 1224/2009 and Article* 114 of Implementing Regulation (EU) 404/2011 and, as applicable, with the obligations established in Article 24 of this Regulation.

Article 33

Inspection reports

- 1. Each NEAFC port inspection shall be documented by the completion of a Port State Control inspection report (PSC 3 Form) as set out in Annex XXII.
- 2. The master of a fishing vessel may add comments to the inspection report, which shall be signed by the inspector and the master at the end of the inspection. A copy of the inspection report shall be given to the master of the fishing vessel or its representative.
- 3. The authorities of the port Member State shall ensure that a copy of each inspection report is transmitted without delay to the flag State of the inspected fishing vessel, to the flag State or States of donor vessels where the vessel has engaged in transhipment operations, and to the NEAFC Secretariat, with the Commission and EFCA in copy. The original or a

6250/24 LO/lf 49 LIFE.2 **LIMITE EN**

- certified copy of each inspection report shall be forwarded on request to the flag State of the inspected vessel.
- 4. Member States shall designate the competent authorities which are to receive inspection reports in accordance with this Article.

SECTION 6

Infringements

Article 34

Infringement procedures

- 1. Where inspectors report an infringement by a fishing vessel relating to any fishing activity and contrary to the conservation and management measures adopted by NEAFC, they shall:
 - (a) record the infringement in the report referred to in Articles 22(3), 23(11) or 33(1);
 - (b) record the evidences deemed necessary relating to the infringement;
 - (c) take all necessary measures to ensure security and continuity of the evidence for subsequent dockside inspection. An identification mark may be affixed securely to any part of the fishing gear which appears to the inspector to be or to have been in contravention of applicable measures; and
 - (d) attempt immediately to communicate with the inspecting Member State authorities and EFCA.
- 2. The inspecting Member State or EFCA if the inspection or surveillance is carried out by the latter shall communicate in writing and by electronic means the details of the infringement to the designated authority of the flag State of the inspected vessel and to the Commission and EFCA, whenever possible, within the first working day following the start of the inspection. Where appropriate, the inspecting Member State or EFCA shall also communicate the findings to the Contracting Party in whose waters the infringement took place and to the State of which the vessel's master is a national.

6250/24 LO/If 50 LIFE.2 **LIMITE EN**

- 3. The inspecting Member State or EFCA shall send without delay the original of the surveillance or inspection report with any supporting documents to the competent authorities of the flag State of the inspected fishing vessel, with copy to the NEAFC Secretariat, the Commission and EFCA.
- 4. In case of infringement of NEAFC rules noted in the report referred to in Article 33(1) (PSC 3 inspection report), the inspecting Member State shall either take appropriate enforcement measures or notify, by e-mail, the designated authorities of the flag Member State or flag Contracting Party of the inspected fishing vessel about the intention to transfer the proceedings. This procedure is without prejudice to the jurisdiction of the inspecting Member State, flag Member State or flag Contracting Party to enforce their own legislation and to the jurisdiction of the flag State regarding fishing activities within the NEAFC Regulatory Area.

Follow-up in the case of an alleged infringement

- 1. Member States shall designate the competent authorities which are to receive the evidence of an infringement. The designated competent authorities notified of an infringement committed by a fishing vessel of that Member State shall take prompt action to receive and consider the evidence of the infringement and conduct any further investigation necessary for the follow up to the infringement and, whenever possible, inspect the fishing vessel concerned.
- 2. Member States shall consider and act upon reports from NEAFC inspectors of other Contracting Parties under the Scheme on the same basis as reports from their own inspectors. Member States shall cooperate with each other and with other Contracting Parties in order to facilitate judicial or other proceedings arising from a report submitted by an inspector under the Scheme.

6250/24 LO/lf 51 LIFE.2 **LIMITE EN**

Serious infringements

For the purpose of this Regulation, the following infringements in respect of fishery resources shall be considered to be serious:

- (a) fishing without a valid authorisation issued by the flag State;
- (b) fishing without quota or after its exhaustion;
- (c) use of prohibited fishing gear;
- (d) serious misrecording of catches of regulated resources;
- (e) repeated failure to comply with Articles 14 and 16 or, in respect of regulated resources, Article 15;
- (f) landing or transhipping in a port not designated in accordance with Article 27;
- (g) failure to comply with the requirements established in Article 28(1) to (4);
- (h) landing or transhipping without authorisation of the port State or before the prenotified estimated time of arrival without permission of the port State as referred to in Article 29;
- (i) preventing inspectors from carrying out their duties;
- (j) directed fishing for a stock which is subject to a moratorium or for which fishing is prohibited;
- (k) falsifying or concealing the markings, identity or registration of a fishing vessel;
- (l) concealing, tampering with or disposing of evidence relating to an investigation;
- (m) multiple violations which together constitute a serious disregard of conservation and management measures;

- engaging in transhipment or joint fishing operations with vessels of a non-Contracting Party which has not been accorded the status of active cooperating non-Contracting Party by NEAFC;
- (o) supplying any provisions, fuel or other services to vessels that have been placed on the list of vessels carrying out IUU fishing referred to in Article 47(1).

Follow up in the case of serious infringements

- 1. If an inspector considers that there are clear grounds for believing that the master or the operator of a fishing vessel has committed a serious infringement, that inspector shall promptly notify that infringement to the competent authorities of the inspecting Member State, the Commission and EFCA. The inspecting Member State or EFCA, in case the inspection was carried out by the latter, shall forward the information without delay to the NEAFC Secretariat, the competent authorities of the flag State of the vessel and, where appropriate, to the flag State or States of the donor vessels when the inspected vessel has engaged in transhipment operations.
- 2. In order to preserve the evidence, the inspector shall take all necessary measures to ensure the security and continuity thereof whilst minimising inconvenience to the vessel and interference with its operations.
- 3. In the case of an inspection at sea in the Regulatory Area, the inspector is entitled to remain on board the fishing vessel for the period necessary to provide information to an inspector duly authorised by the flag Contracting Party or until the response of the flag *Member State or flag* Contracting Party requires the inspector to leave the fishing vessel.

Article 38

Follow-up in the case of serious infringements by a Union fishing vessel

1. Flag Member State shall respond to a notification of serious infringement without delay and shall ensure that the Union fishing vessel concerned is inspected within 72 hours by an inspector duly authorised in relation to the infringement.

6250/24 LO/lf 53
LIFE.2 LIMITE EN

- 2. Following notification of the results of the examination referred to in paragraph 1 and Article 37(1), the flag Member State shall, if the evidence so warrants, require the fishing vessel to proceed immediately to a port designated by that flag Member State for a thorough inspection under its authority and in the presence of a NEAFC inspector from any other Contracting Party that wishes to participate.
- 3. The flag Member State may authorise the inspecting State to bring without delay the fishing vessel to a port designated by the flag Member State.
- 4. If the fishing vessel is not called to port, the flag Member State must provide due justification in a timely manner to EFCA and the Commission, which shall forward the information to the inspecting Contracting Party and the NEAFC Secretariat.
- 5. Where a fishing vessel is required to proceed to port for a thorough inspection pursuant to paragraphs 2 or 3, a NEAFC inspector from another Contracting Party may, subject to the consent of the flag Member State of the fishing vessel, board and remain on board the fishing vessel as it proceeds to port and may be present during the inspection of the fishing vessel in port.
- 6. Flag Member States shall promptly inform the Commission and EFCA of the outcome of the inspection and of the measures that they have adopted as a result of the infringement.

Measures to ensure compliance

Member *States* shall ensure that appropriate measures are systematically taken, including administrative action or criminal proceedings in conformity with their national law, against the natural or legal persons responsible for a breach of the *applicable* conservation and management measures adopted by NEAFC *that are enforceable on them*.

6250/24 LO/If 54 LIFE.2 **LIMITE EN**

Reports on surveillance and inspection activities, on infringements and their follow-up and on IUU activities

- 1. By 1 February each year, each Member State shall report to EFCA and the Commission the following information:
 - (a) the number of inspections it has carried out under Articles 22, 23 and 31, specifying the number of inspections by flag State of the inspected fishing vessel and, in the case of infringement, the date and position of the respective fishing vessel and the nature of infringement;
 - (b) the number of hours flown and the number of hours at sea on NEAFC patrols, the number of sightings by flag State of the sighted vessels and the list of individual fishing vessels for which a surveillance report has been completed;
 - (c) the number of inspections of non-Contracting Party vessels that it conducted under this Scheme at sea or in its ports, the names of the vessels inspected and their respective flag States, the dates of the inspections, the names of any ports where the inspections were conducted and the results of such inspections;
 - (d) where fish are landed or transhipped following an inspection pursuant to this Scheme, the report shall also include the evidence presented pursuant to Article 46; and
 - (e) the status of the proceedings concerning each infringement of the conservation and management measures adopted by NEAFC which were committed during the previous calendar year. The infringements shall continue to be listed in each subsequent report until the proceedings are concluded in accordance with the relevant provisions of national law. The report shall indicate the status of the proceedings and in particular whether the case is pending, under appeal or still under investigation. The report shall describe in specific terms any sanctions or penalties imposed, stating in particular the amount of fines, the value of forfeited fish and/or gear, any written warnings given and, if no action has been taken, the reasons thereof.

- 2. The information referred to in paragraph 1 shall be provided in conformity with the templates adopted by NEAFC.
- 3. EFCA shall compile a Union report on the basis of the reports of the Member States and the information available under the Union joint inspection and surveillance Scheme. EFCA shall send the Union report to the Commission by 20 February each year. The Commission shall send the Union report to the NEAFC Secretariat by 1 March each year.

SECTION 7

MEASURES TO PROMOTE COMPLIANCE BY NON-CONTRACTING PARTY FISHING VESSELS

Article 41

Scope

This Section shall apply to non-Contracting Parties' fishing vessels used or intended for use for fishing activities carried out in respect of fishery resources in the Convention Area.

Article 42

Sightings and identifications of non-Contracting Party fishing vessels

- 1. Member States or EFCA shall transmit without delay any information regarding non-Contracting Party vessels sighted or otherwise identified as engaging in fishing activities in the Convention Area to EFCA with the Commission in copy. EFCA shall inform promptly the NEAFC Secretariat and all other Member States of each sighting report it receives.
- 2. EFCA or the Member State which sighted the non-Contracting Party fishing vessel shall attempt to inform that vessel without delay that it has been sighted or by other means identified as engaging in fishing activities in the Convention Area and is consequently presumed, unless its flag State has been accorded the status of active cooperating non-Contracting Party by NEAFC, to be undermining the conservation and management measures adopted by NEAFC.

6250/24 LO/If 56
LIFE.2 **LIMITE EN**

3. In the case of a non-Contracting Party fishing vessel sighted or by other means identified as engaging in transhipment activities, the presumption of undermining the NEAFC conservation and management measures adopted by NEAFC shall apply to any other non-Contracting Party fishing vessel that has been identified as having engaged in such activities with that vessel.

Article 43

Inspections at sea

- 1. NEAFC inspectors shall request permission to board and inspect non-Contracting Party fishing vessels sighted or otherwise identified by a Contracting Party as engaging in fishing activities in the Convention Area. If the master consents to the boarding and inspection of the vessel, the inspection shall be documented by the completion of an inspection report, as set out in Annex XVII.
- 2. NEAFC inspectors shall without delay transmit a copy of the inspection report to the master of the non-Contracting Party fishing vessel, to the Commission and to EFCA. EFCA shall forward the copy promptly to the NEAFC Secretariat. Where the evidence in that report so warrants, a Member State shall take appropriate action in accordance with international law.
- 3. If the master does not consent to the boarding and inspection of his vessel or does not fulfil any one of the obligations laid down in Article 24(b) to (f), the non-Contracting Party fishing vessel shall be presumed to have engaged in IUU fishing activities. The NEAFC inspector shall inform without delay EFCA and the Commission. The Commission shall promptly inform the NEAFC Secretariat.

Article 44

Entry into port

1. The masters of a non-Contracting Party fishing vessel intending to call into port shall notify the competent authorities of the port Member State in accordance with the provisions of Article 28. The port Member State concerned shall forward this information

6250/24 LO/lf 57 LIFE.2 **LIMITE EN**

- without delay to the flag State of the fishing vessel and to the NEAFC Secretariat with the Commission and EFCA in copy.
- 2. The port Member State shall prohibit the entry into its ports of non-Contracting Party fishing vessels that have not given the required prior notice of entry or provided the information referred to in paragraph 1.
- 3. The port Member State shall communicate without delay the decision to prohibit the entry into port to the master of the non-Contracting Party fishing vessel or to a representative of the master, to the flag State of the vessel and to the NEAFC Secretariat with the Commission and EFCA in copy.

Inspections in port

- 1. Member States shall ensure that all non-Contracting Party fishing vessels allowed to enter one of their ports are inspected in accordance with the provisions of Article 31(4) to (8). The non-Contracting Party fishing vessel shall not be allowed to land or tranship any fish until the inspection is completed. Each inspection shall be documented by the completion of an inspection report as provided for in Article 33.
- 2. Where the master of the non-Contracting Party fishing vessel has failed to fulfil any of the obligations laid down in Article 24(b) to (f), the vessel shall be presumed to have engaged in IUU activities.
- 3. The port Member State shall immediately transmit the information on the results of all inspections of non-Contracting Party fishing vessels conducted in its ports and concerning subsequent action to the NEAFC Secretariat with the Commission and EFCA in copy.

6250/24 LO/If 58
LIFE.2 **LIMITE EN**

Landings, transhipments and use of port

- 1. Landings, transhipments or other use of port by non-Contracting Party vessels may only start after authorisation has been given by the competent authorities of the port Member State in accordance with Article 7 of Council Regulation (EC) No 1005/2008.
- 2. When a non-Contracting Party fishing vessel has entered the port, Member States shall deny that vessel landing, transhipping, processing and packaging of fishery resources and other port services, including refuelling, resupplying, maintenance and dry-docking, if:
 - (a) the vessel has been inspected pursuant to Article 45 and the inspection reveals that there are species on board which are subject to NEAFC recommendations, unless the master of that fishing vessel provides satisfactory evidence to the competent authorities proving that the fish were caught outside the Regulatory Area or in compliance with all relevant NEAFC recommendations; or
 - (b) the flag State of that fishing vessel, or the flag State or States of donor fishing vessels when the vessel has engaged in transhipment operations, does not provide the confirmation in accordance with the provisions of Article 29; or
 - (c) the master of that vessel has failed to fulfil any one of the obligations laid down in Article 24(b) to (f); or
 - (d) Member States have received clear evidence that the fishery resources on board were taken in the waters under the jurisdiction of a Contracting Party in contravention of applicable regulations; or
 - (e) Member States have sufficient proof that the vessel has otherwise been engaged in IUU fishing activities in the Convention Area or has supported such fishing activities.
- 3. In the case of denial under paragraph 2, Member States shall communicate their decision to the master of the non-Contracting Party fishing vessel or to a representative of the master and to the NEAFC Secretariat with the Commission and EFCA in copy.

- 4. Member States shall withdraw their denial of the use of their ports in respect of a non-Contracting Party fishing vessel only if there is sufficient proof that the grounds on which use was denied were inadequate or erroneous or that such grounds no longer exist.
- 5. Where a Member State has withdrawn its denial pursuant to paragraph 4, it shall promptly notify those to whom a communication was made pursuant to paragraph 3.

Action against vessels appearing in the NEAFC IUU vessel lists

- 1. Member States shall ensure that fishing vessels appearing in the NEAFC provisional ('A') or confirmed ('B') lists of vessels carrying out IUU fishing are:
 - (a) inspected in accordance with the provisions of Article 45 when they enter their ports;
 - (b) not authorised to land or tranship in their ports or;
 - (c) not given assistance in any way or allowed to participate in any transhipment or joint fisheries operations by fishing vessels, support vessels, refuel vessels, mother-ships and cargo vessels flying their flag; and
 - (d) not supplied with provisions, fuel or other services.
- 2. The provisions laid down in paragraphs 1(b) to (d) shall not apply to vessels appearing on the NEAFC IUU 'A' list where a recommendation has been made to NEAFC that the vessels in question should be removed from the 'A' list.
- 3. Further to the measures under paragraph 1, Member States shall take the following measures regarding vessels appearing on the 'B' list:
 - (a) prohibit the entry into their ports of such vessels and communicate such prohibition in accordance with Article 44(3);
 - (b) prohibit the authorisation of such vessels to fish in waters under their national jurisdiction;
 - (c) prohibit the chartering of such vessels;

6250/24 LO/If 60 LIFE.2 **LIMITE EN**

- (d) refuse the granting of their flag to such vessels;
- (e) prohibit the imports of fish coming from such vessels;
- (f) prohibit importers, transporters and other sectors concerned, from transhipping and trading of fishery products caught by such vessels; and
- (g) collect and exchange any appropriate information with other Member States and Contracting Parties other than the Union or cooperating non-Contracting Parties with the aim of detecting, controlling and preventing false import/export certificates regarding fishery products from such vessels.
- 4. The provisions in paragraphs 1(d), 3(a) and (d) shall not apply where Contracting Parties are permitted to supply provisions, fuel or other services or grant their flag to a vessel on the IUU list following a recommendation made to NEAFC based on satisfactory evidence showing that a vessel is destined for scrapping or will be permanently reassigned for purposes other than fishing activities.

TITLE III

MEASURES APPLICABLE TO CERTAIN PELAGIC FISHERIES

Chapter I

General provisions

Article 48

Scope

Unless otherwise provided, this Title applies to Union fishing vessels and third country fishing vessels operating in Union waters engaged in fisheries on herring (Clupea harengus), mackerel (Scomber scombrus), horse mackerel (Trachurus spp.) and blue whiting (Micromesistius poutassou) in the *following geographical areas:*

(a) the NEAFC Convention Area; and

(b) Union waters of CECAF.

Chapter II

Pelagic fisheries

Article 49

Catch handling and discharge restrictions on pelagic fishing vessels

- 1. The maximum space between bars in the water separator on board pelagic fishing vessels shall be 10 mm. The bars shall be welded in place. If holes are used in the water separator instead of bars, the maximum diameter of the holes shall not exceed 10 mm. Holes in the chutes before the water separator shall not exceed 15 mm in diameter.
- 2. The master of a pelagic fishing vessel shall carry on board at all times drawings related to the catch handling and discharge capabilities. The drawings and any modification thereto shall be certified by the competent authorities of the flag Member State. The master shall send a copy of the drawings and any modifications thereto to the competent fisheries authorities of the flag Member State, which shall carry out periodic verifications on the accuracy of the drawings.
- 3. Pelagic fishing vessels are prohibited from discharging fish under their water line, including from buffer tanks or refrigerated seawater tanks.
- 4. Any discharge points under the waterline shall be sealed. However, the flag Member States may issue a fishing authorisation in accordance with Article 7 of Council Regulation (EC) No 1224/2009 allowing a discharge point under the waterline not to be sealed, provided that:
 - (a) any use of the discharge point can be monitored by the control authorities by remote electronic means; and
 - (b) the discharge point and associated electronic monitoring means are described in the certified drawings referred to in paragraph 2.

6250/24 LO/If 62 LIFE.2 **LIMITE EN**

Restrictions on the use of automatic grading equipment

- 1. The carrying or use on board of a fishing vessel of equipment capable of automatically grading by size herring, mackerel, blue whiting or horse mackerel shall be prohibited.
- 2. By way of derogation from paragraph 1, the carrying on board and use of such equipment is permitted provided that:
 - (a) the whole of the catch which may be lawfully retained on board
 - i. is stored in a frozen state,
 - ii. the graded fish are frozen immediately after grading, processing and packing and no graded fish is returned to the sea except for by-products such as offal or heads, and
 - iii. the equipment is installed and located on the vessel in such a way as to ensure immediate freezing and not to allow the return of marine species to the sea; or
 - (b) the grading equipment on board the vessel has been removed from a power source and sealed by competent authorities prior to the start of the fishing trip rendering the grading system unable to be used until the competent authorities remove the seals; or
 - (c) the fishing vessel is equipped with remote electronic monitoring systems on board for the purpose of verifying compliance with the landing obligation; or
 - (d) the fishing vessel has an observer on board with the purpose of monitoring compliance with the landing obligation.

Article 51

Move-on provisions

Masters of fishing vessels shall change the fishing area in which they operate from any position of a previous fishing operation in which more than 10 % by live weight of the

6250/24 LO/lf 63 LIFE.2 **LIMITE EN** catches of any of the species referred to in Article 48 consist of catches below the relevant minimum conservation reference sizes.

Chapter III

Special rules for weighing and processing facilities

Article 52

Remote surveillance

- 1. Port Member States shall ensure surveillance by camera and sensor technologies at landing and processing facilities *for landings exceeding 10 tonnes and* where more than *3 000* tonnes per year, *in total*, of the species referred to in Article 48 are weighed. *For that purpose, Member States shall make publicly available a list of their ports that meet those thresholds and where those requirements are to apply.*
- 2. The surveillance shall apply to the landing and processing locations and facilities and cover the flow of landed fish until the weighing has been completed. This requirement does not apply during the transportation of landed catches to the processing and weighing facility.
- 3. The person responsible for the weighing shall:
 - (a) provide the competent authorities with live stream and real-time access to the surveillance data; and
 - (b) store the surveillance data for a minimum period of 6 months and a maximum period of 3 years and provide the competent authorities with a copy of the stored data upon request.
- 4. The data obtained in accordance with this Article shall be used solely for fisheries control purposes and shall not be used for the identification of natural persons.

6250/24 LO/lf 64 LIFE.2 **LIMITE EN**

TITLE IV FINAL PROVISIONS

Article 53

Data management, protection of personal data and confidentiality

- 1. Personal data required for the application of Article 7(2), Article 13, Article 14(1), Article 15(1), Article 16(1), point (d), Article 17(3) to (5), Article 20(2), Article 21(2) to (5) and (7) and (8), Article 22(2) and (3), Article 23(11) and (12), Article 24, points (f) and (g), Article 27(1) and (2), Article 28(1) and (2), Article 30(3) and (4), Article 31(5), Article 33, Article 34, Article 35(1), Article 37(1), Article 38(1), Article 39, Article 40(1) and (3), Article 42(1), Article 43(1) and (2), Article 45(3), Article 47(1) and (3), Article 49(2) and (4), Article 50(2), points (c) and (d), and Article 52 shall be collected and processed by the authorities of the Member States, EFCA and the Commission for the following purposes:
 - (a) complying with the obligations of identifying relevant contact points and carry out data exchanges of fisheries data in accordance with Articles 7 and 8, Articles 13 to 19, Article 21 and 22, Articles 27 to 31, Articles 33 to 35, Articles 37 to 40, Articles 42 to 46, Articles 49 and 50 and Article 52 of this Regulation;
 - (b) monitoring of fishing opportunities including quota uptake in accordance with Article 18 of this Regulation;
 - (c) validation of data in accordance with Article 17 of this Regulation;
 - (d) monitoring, control, inspection and surveillance of fishing activities in accordance with Article 19 to 47 of this Regulation; and
 - (e) enquiries pertaining to complaints, infringements, and judicial or administrative proceedings, in accordance with Articles 35 to 40 and Articles 42 to 47 of this Regulation.
- 2. Personal data received in accordance with this Regulation shall not be stored for longer than it is necessary for the purpose it was collected and, in any event, longer than 5 years

from the collection, except for personal data that is necessary to allow the follow up of complaints, infringements and judicial or administrative proceedings, which may be retained until the end of the concerned procedure, administrative or judicial proceedings or the time needed for the application of sanctions. If the information is retained for a longer period, the data shall be anonymized.

- 3. The authorities of the Member States shall be regarded as controllers as defined in Article 4(7) of Regulation (EU) 2016/679 in relation with the processing of personal data which they collect and transmit pursuant to this Regulation.
- 4. The Commission and EFCA shall be each regarded as controllers as defined in Article 3(8) of Regulation (EU) 2018/1725 in relation with the processing of personal data which they collect and transmit pursuant to this Regulation.
- 5. In addition to the obligations established in Regulations (EU) 2016/679 and (EU) 2018/1725, the authorities of the Member States, EFCA and the Commission shall each:
 - (a) ensure confidential treatment when transmitting and receiving electronic data;
 - (b) take the necessary measures to comply with the confidentiality and security provisions set out in Recommendations approved by NEAFC, including appropriate encryption protocols to ensure confidentiality and authenticity;
 - (c) where necessary, at the request of the NEAFC Secretariat, rectify or erase electronic reports or messages processed in a manner which does not comply with this Regulation;
 - (d) ensure that electronic data is stored and used only for monitoring, control, inspection and enforcement or other purposes specified in this Regulation; and
 - (e) ensure that all transmission of electronic data use data communication systems duly tested with the NEAFC Secretariat.
- 6. The authorities of the Member States, EFCA and the Commission shall each ensure the security of the processing of personal data in respect of the processing of personal data that takes place for the application of this Regulation, including the processing of personal data by the authorities having a right to access relevant fisheries databases. In particular, they shall adopt the necessary measures, including a business continuity plan and measures to

6250/24 LO/lf 66
LIFE.2 **LIMITE EN**

comply with the Guidelines and Terms and Conditions for the Information Security Management System adopted by NEAFC Recommendation 08:2014, in order to:

- (a) physically protect data, including by making contingency plans for the protection of critical infrastructure;
- (b) prevent the unauthorised reading, copying, modification or removal of data media;
- (c) prevent the unauthorised input of data and the unauthorised access, modification or deletion of recorded personal data;
- (d) prevent the unauthorised processing of data and any unauthorised copying, modification or deletion of data;
- (e) ensure that persons authorised to access the relevant fisheries data bases have access only to the data covered by their access authorisation, by means of individual user identities and confidential access modes only;
- (f) ensure that it is possible to verify and establish to which bodies personal data may be transmitted and what data has been processed in the relevant fisheries data bases, when, by whom and for what purpose;
- (g) prevent the unauthorised reading, copying, modification or deletion of personal data during the transmission of personal data to or from the relevant fisheries data bases or during the transport of data media, in particular by means of appropriate encryption techniques; and
- (h) monitor the effectiveness of the security measures referred to in this paragraph and take the necessary organisational measures related to internal monitoring to ensure compliance with this Regulation.
- 7. The obligations under Article 113 of Council Regulation (EC) No 1224/2009 shall also apply to the data collected and received within the framework of this Regulation.

6250/24 LO/lf 67 LIFE.2 **LIMITE EN**

Procedure for amendments

- 1. The Commission is empowered to adopt delegated acts in accordance with Article 55 *in order to implement* measures adopted by NEAFC *amending*:
 - (-a) the list of codes of product form, type of packing, type of container and type of processing set out in Annex VIa;
 - (a) the procedures for the notification of contact points referred to in Article 7(1) to (3);
 - (b) the procedures for the transmission of notifications and authorisations of fishing vessels provided for in Article 8(1) and (2);
 - (c) the requirements for stowage plans set out in Article 13(3)(b);
 - (d) the procedures for communications of transhipments set out in Article 15(1) to (3);
 - (e) the procedures for communications to the NEAFC Secretariat set out in Article 17(1) and (8);
 - (f) the procedures for the global reporting of catch and fishing effort provided for in Article 18;
 - (g) the procedures for the notification of deployments of inspection vessels and aircrafts set out in Article 21(7);
 - (h) the surveillance procedure set out in Article 22;
 - (i) the procedures for the notification of infringements referred to in Article 34(2) and (3);
 - (j) the list of regulated resources set out in the Annex I;
 - (k) the list of VME indicator species set out in Annex II;
 - (l) the coordinates of the existing bottom fishing areas set out in Annex III;
 - (m) the technical measures applicable in the Regulatory Area set out in Annex IV;

- (n) the data elements of the messages set out in Annex V;
- (o) the data elements of the production logbook set out in Annex VI;
- (p) the data elements of the electronic fishing logbook, transhipment and port of landing reports set out in Annex VII;
- (q) the data transmission format and data elements set out in Annex X;
- (r) the FMC marking procedures set out in Annex XI;
- (s) the data elements for the notification of inspector and inspection platforms set out in Annex XIII;
- (t) the data elements for the notification of surveillance activities set out in Annex XV;
- (u) the data elements for the transmission of surveillance and sighting reports set out in Annex XVI;
- (v) the inspection report templates set out in Annex XVII and XXII;
- (w) the rules on the construction and use of boarding ladders set out in Annex XVIII;
- (x) the data elements of the notification of designation of ports set out in Annex XIX; and
- (y) the template of the port state control forms set out in Annex XX.
- 2. Amendments in accordance with paragraph 1 shall be strictly limited to the implementation of measures amending or supplementing the NEAFC Scheme and other NEAFC Recommendations.
- 3. The Commission is empowered to adopt delegated acts in accordance with Article 55 amending Title III of this Regulation to adapt it to measures endorsed by the Union and other North East Atlantic coastal States, *as documented in an agreed record of proceedings*, in consultations relating to the control of the fisheries referred to in Article 48, *or within the framework of NEAFC*, concerning:
 - (a) the restrictions for pelagic vessels on catch handling and discharge set out in Article 49:

6250/24 LO/lf 69 LIFE.2 **LIMITE EN**

- (b) the derogations on the prohibition to use automatic grading equipment set out in Article 50(2); ■
- (c) the move-on provisions referred to in Article 51; and
- (ca) the thresholds referred to in Article 52.
- 4. Amendments in accordance with paragraph 3 shall be strictly limited to the implementation of measures which amend or supplement the control of the fisheries referred to in Article 48:
 - (a) endorsed by the Union and other North-East Atlantic coastal States in consultations; or (b) adopted within the framework of NEAFC and which are binding on the Union.

Exercise of the delegation

- 1. The power to adopt delegated acts is conferred on the Commission subject to the conditions laid down in this Article.
- 2. The power to adopt delegated acts referred to in Article 54 shall be conferred on the Commission for a period of five years from 1 December 2023. The Commission shall draw up a report in respect of the delegation of power not later than nine months before the end of the five-year period. The delegation of power shall be tacitly extended for periods of an identical duration, unless the European Parliament or the Council opposes such extension not later than three months before the end of each period.
- 3. The delegation of power referred to in Article 54 may be revoked at any time by the European Parliament or by the Council. A decision to revoke shall put an end to the delegation of the power specified in that decision. It shall take effect the day following the publication of the decision in the Official Journal of the European Union or at a later date specified therein. It shall not affect the validity of any delegated act already in force.
- 4. Before adopting a delegated act, the Commission shall consult experts designated by each Member State in accordance with the principles laid down in the Interinstitutional Agreement on Better Law-Making of 13 April 2016.

6250/24 LO/lf 70 LIFE.2 **LIMITE EN**

- 5. As soon as it adopts a delegated act, the Commission shall notify it simultaneously to the European Parliament and to the Council.
- 6. A delegated act adopted pursuant to Article 54 shall enter into force only if no objection has been expressed either by the European Parliament or the Council within a period of two months of notification of that act to the European Parliament and the Council or if, before the expiry of that period, the European Parliament and the Council have both informed the Commission that they will not object. That period shall be extended by two months at the initiative of the European Parliament or of the Council.

Amendments to other Regulations

- 1. In Council Regulation (EC) No 1224/2009, Articles 54b and 54c are deleted.
- 2. In Regulation (EU) 2019/1241, Article 5(h), Chapter VI and Annex XII are deleted.

Article 57

Repeals

- 1. Council Regulations (EEC) No 1899/85 *and* (*EEC*) *No 1638/87 and Regulation (EU)* No 1236/2010 are repealed.
- 2. References to the repealed Regulations shall be construed as references to this Regulation.

Article 58

Entry into force and application

This Regulation shall enter into force on the third day following that of its publication in the Official Journal of the European Union.

Article 49(4) and Article 52 shall apply from 1 January 2026.

This Regulation shall be binding in its entiret	y and directly applicable in all Member States.
Done at Brussels,	
For the European Parliament	For the Council
The President	The President

ANNEX I REGULATED RESOURCES

1. PELAGIC AND OCEANIC SPECIES

Stock (common name)	FAO code	Scientific name	ICES subareas and divisions
Redfish	REB	Sebastes mentella	1, 2, 5, 12, 14
Norwegian spring spawning herring (Atlanto Scandian)	HER	Clupea harengus	1, 2, 4a, 5, 14
Blue whiting	WHB	Micromesistius poutassou	1-9, 12, 14
Mackerel	MAC	Scomber scombrus	1-8, 9a, 12, 14
Capelin	CAP	Mallotus villosus	1, 2, 5, 14
Horse mackerel	НОМ	Trachurus trachurus	2a, 4a, 5b, 6a, 7a- c and e-k, 8

2. DEEP-SEA SPECIES

Stock (common name)	FAO code	Scientific name	ICES subareas
Baird's smooth head	ALC	Alepocehalus bairdii	1 to 14
Risso's smooth head	РНО	Alepocephalus rostratus	1 to 14
Blue antimora (Blue hake)	ANT	Antimora rostrata	1 to 14
Black scabbard fish	BSF	Aphanopus carbo	1 to 14
Iceland catshark	API	Apristuris spp	1 to 14
Argentines	ARG	Argentina spp	1 to 14
Greater Argentine	ARU	Argentina silus	1 to 14
Alfonsinos nei	ALF	Beryx spp.	1 to 14
Tusk	USK	Brosme brosme	1 to 14
Gulper shark	GUP	Centrophorus granulosus	1 to 14
Leafscale gulper shark	GUQ	Centrophorus squamosus	1 to 14
Black dogfish	CFB	Centroscyllium fabricii	1 to 14
Portuguese dogfish	СҮО	Centroscymnus coelolepis	1 to 14
Longnose velvet dogfish	СҮР	Centroscymnus crepidater	1 to 14

Stock (common name)	FAO code	Scientific name	ICES subareas
Deep-water red crab	KEF	Chacon (Geyron) affinis	1 to 14
Red gurnard	GUR	Chelidonichthys cuculus	1 to 14
Rabbit fish (Rattail)	СМО	Chimaera monstrosa	1 to 14
Opal chimaera	WCH	Chimaera opalescens	1 to 14
Frilled shark	НХС	Chlamydoselachus anguineus	1 to 14
Conger eel	COE	Conger conger	1 to 14
Roundnose grenadier	RNG	Coryphaenoides rupestris	1 to 14
Kitefin shark	SCK	Dalatias licha	1 to 14
Birdbeak dogfish	DCA	Deania calcea	1 to 14
Black (Deep-water) cardinal fish	EPI	Epigonus telescopus	1 to 14
Lantern sharks <i>nei</i>	SHL	Etmopterus spp	1 to 14
Greater lantern shark	ETR	Etmopterus princeps	1 to 14
Velvet belly	ETX	Etmopterus spinax	1 to 14
Cod	COD	Gadus morhua	1 to 14
Blackmouth dogfish	SHO	Galeus melastomus	1 to 14
Mouse catshark	GAM	Galeus murinus	1 to 14
Smallspine spookfish	НСН	Harriotta haeckeli	1 to 14
Pacific longnose chimaera	HCR	Harriotta raleighana	1 to 14
Bluemouth (Blue mouth redfish)	BRF	Helicolenus dactylopterus	1 to 14
Bluntnose six-gilled shark	SBL	Hexanchus griseus	1 to 14
Orange roughy	ORY	Hoplostethus atlanticus	1 to 14
Silver roughy (Pink)	HPR	Hoplostethus mediterraneus	1 to 14
Small-eyed rabbitfish	CYA	Hydrolagus affinis	1 to 14
Large-eyed rabbit fish (Ratfish)	СҮН	Hydrolagus mirabilis	1 to 14
Portuguese rabbitfish	KXA	Hydrolagus lusitanicus	1 to 14
Pale chimaera	CYZ	Hydrolagus pallidus	1 to 14
Silver scabbard fish (Cutless fish)	SFS	Lepidopus caudatus	1 to 14
Megrim	LEZ	Lepidorhombus spp	1 to 14
Greater eelpout	LXK	Lycodes esmarkii	1 to 14

Stock (common name)	FAO code	Scientific name	ICES subareas
Roughhead grenadier (Rough rattail)	RHG	Marcrourus berglax	1 to 14
Whiting	WHG	Merlangius merlangus	1 to 14
Haddock	HAD	Melanogrammus aeglefinus	1 to 14
Hake	HKE	Merluccius merluccius	1 to 14
Blueling	BLI	Molva dypterigia	1 to 14
Ling	LIN	Molva molva	1 to 14
Common mora	RIB	Mora moro	1 to 14
Sailfin roughshark (Sharpback shark)	OXN	Oxynotus paradoxus	1 to 14
Red (blackspot) seabream	SBR	Pagellus bogaraveo	1 to 14
Northern shrimp	PRA	Pandalus borealis	1 to 14
Forkbeards <i>nei</i>	FOX	Phycis spp.	1 to 14
Greater forkbeard	GFB	Phycis blennoides	1 to 14
Saithe	POK	Pollachius virens	1 to 14
Wreckfish	WRF	Polyprion americanus	1 to 14
Round skate	RJY	Rajafyllae	1 to 14
Arctic skate	RJG	Raja hyperborean	1 to 14
Norwegian skate	JAD	Rajanidarosiensus	1 to 14
Greenland halibut	GHL	Rheinhardtius hippoglossoides	1 to 14
Straightnose rabbitfish	RCT	Rhinochimaera atlantica	1 to 14
Knifetooth dogfish	SYR	Scymnodon ringens	1 to 14
Golden redfish	REG	Sebastes norvegicus	1 to 14
Small redfish (Norway haddock)	SFV	Sebastes viviparus	1 to 14
Greenland shark	GSK	Somniosus microcephalus	1 to 14
Spiny (Deep-sea) scorpionfish	TJX	Trachyscorpia cristulata 1 to 14	
Roughsnout grenadier	TSU	Trachyrincus scabrus	1 to 14
Grenadiers	RTX	Macrouridae	1 to 14
Eelpout	ELP	Zoarces viviparus	1 to 14

3. OTHER REGULATED RESOURCES

Stock (common name)	FAO code	ScientificName	ICES subareas
Porbeagle ¹	POR	Lamna nasus	1 to 14
Spiny dogfish / spurdog	DGS	Squalus acanthias	1 to 14
Basking shark ¹	BSK	Cetorhinus maximus	1 to 14

¹ As long as the NEAFC Recommendations on these stocks are in effect.

ANNEX II

VME INDICATOR SPECIES

The following is a list of seven habitat types as well as physical elements for the NEAFC Regulatory Area, with the taxa most likely to be found in these habitats, which shall be considered as VME indicators.

VME habitat type		Representative taxa
1. Cold-water co	oral reef	
a. Lophel	lia pertusa reef	Lophelia pertusa
b. Soleno	smilia variabilis reef	Solenosmilia variabilis
2. Coral garden		
a) Hard bottom ga	arden	
i.	Hard bottom gorgonian and black coral gardens	Anthothelidae Chrysogorgiidae Isididae, Keratoisidinae Plexauridae Acanthogorgiidae Coralliidae Paragorgiidae Primnoidae Schizopathidae
ii.	Colonial scleractinians on rocky outcrops	Lophelia pertusa Solenosmilia variabilis
iii.	Non-reefal scleractinian aggregations	Enallopsammia rostrata Madrepora oculata
b) Soft-bottom con	ral gardens	
i.	Soft-bottom gorgonian and black coral gardens	Chrysogorgiidae
ii.	Cup-coral fields	Caryophylliidae Flabellidae
iii.	Cauliflower coral fields	Nephtheidae
3. Deep-sea spor	nge aggregations	
Other sponge aggregation	ions	Geodiidae Ancorinidae Pachastrellidae
Hard-bottom sponge ga	ardens	Axinellidae Mycalidae Polymastiidae Tetillidae
Glass sponge commun	ities	Rossellidae Pheronematidae
Seapen fields		Anthoptilidae Pennatulidae Funiculinidae Halipteridae

	Kophobelemnidae Protoptilidae Umbellulidae Vigulariidae
Tube-dwelling anemone patches	Cerianthidae
Mud- and sand-emergent fauna	Bourgetcrinidae Antedontidae Hyocrinidae Xenophyophora Syringamminidae
Bryzoan patches	

Physical elements

Explanation

Isolated seamounts Non-MAR seamounts

Steep-slopes and peaks on mid-ocean ridges Steep ridges and peaks support coral gardens and

other VME species in high density

Knolls A typographic feature that rises less than 1,000

metres from the seafloor

Canyon-like features A steep sided "catchment" feature not necessarily

associated with a shelf, island or bank margin

Steep flanks >6.4° From NAFO SCR Doc. 11/73

ANNEX III EXISTING BOTTOM FISHING AREAS

1. Existing fishing area: coordinates of Hatton Bank (HAR 1-5)

HAR 1

	HAR 1					
	lat	lon	LAT	LON		
1	60.0557	-14.2048	60°03.34	-14°12.29		
2	59.6708	-14.0275	59°40.25	-14°01.65		
3	59.5262	-14.2562	59°31.57	-14°15.37		
4	59.3197	-14.6393	59°19.18	-14°38.36		
5	59.2495	-14.8738	59°14.97	-14°52.43		
6	59.1178	-14.9539	59°07.07	-14°57.23		
7	59.0620	-15.7430	59°03.72	-15°44.58		
8	58.9765	-15.9202	58°58.59	-15°55.21		
9	59.0620	-16.3034	59°03.72	-16°18.20		
10	59.2992	-16.5207	59°17.95	-16°31.24		
11	59.6160	-16.5207	59°36.96	-16°31.24		
12	59.6160	-15.4456	59°36.96	-15°26.74		
13	59.8005	-14.8280	59°48.03	-14°49.68		
14	60.0670	-14.3420	60°04.02	-14°20.52		
15	60.0557	-14.2048	60°03.34	-14°12.29		

HAR 2

	HAR 2					
	lat	lon	LAT	LON		
1	59.6998	-16.7094	59°41.99	-16°42.56		
2	59.2496	-16.8066	59°14.97	-16°48.39		
3	59.1530	-17.4699	59°09.18	-17°28.19		
4	58.9913	-17.3384	58°59.48	-17°20.30		
5	59.0884	-16.9552	59°05.30	-16°57.31		
6	58.9618	-16.7094	58°57.71	-16°42.56		
7	58.4600	-17.4584	58°27.60	-17°27.51		
8	58.1897	-17.5156	58°11.38	-17°30.94		
9	58.0901	-17.2297	58°05.41	-17°13.78		
10	57.9720	-17.2412	57°58.32	-17°14.47		
11	57.9144	-17.1039	57°54.86	-17°06.23		
12	57.8292	-17.0925	57°49.75	-17°05.55		
13	57.5511	-17.7844	57°33.07	-17°47.06		
14	57.4928	-18.2075	57°29.57	-18°12.45		
15	57.2955	-18.4935	57°17.73	-18°29.61		
16	57.2151	-18.8194	57°12.91	-18°49.16		
17	57.0662	-19.3512	57°03.97	-19°21.07		

18	56.4992	-19.5399	56°29.95	-19°32.39
19	56.6127	-20.0202	56°36.76	-20°01.21
20	56.3791	-20.4377	56°22.75	-20°26.26
21	56.3791	-20.6435	56°22.75	-20°38.61
22	56.4992	-20.8494	56°29.95	-20°50.96
23	56.6190	-20.8494	56°37.14	-20°50.96
24	56.8354	-20.4262	56°50.13	-20°25.57
25	57.2368	-20.5635	57°14.21	-20°33.81
26	57.5818	-20.5635	57°34.91	-20°33.81
27	57.8566	-20.1803	57°51.40	-20°10.82
28	57.9235	-19.8830	57°55.41	-19°52.98
29	58.4809	-19.2425	58°28.85	-19°14.55
30	58.6806	-19.2826	58°40.84	-19°16.95
31	58.9766	-18.9967	58°58.59	-18°59.80
32	59.2145	-18.2876	59°12.87	-18°17.26
33	59.2700	-17.9216	59°16.20	-17°55.30
34	59.5001	-17.6643	59°30.01	-17°39.86
35	59.6998	-16.7094	59°41.99	-16°42.56

HAR 3

	HAR 3					
	lat	lon	LAT	LON		
1	54.9406	-17.2011	54°56.44	-17°12.07		
2	54.5810	-18.0303	54°34.86	-18°01.82		
3	54.4083	-18.3962	54°24.50	-18°23.77		
4	54.4781	-19.0538	54°28.69	-19°03.23		
5	54.4150	-19.3112	54°24.90	-19°18.67		
6	53.9767	-19.9516	53°58.60	-19°57.10		
7	54.1847	-20.1289	54°11.08	-20°07.73		
8	54.3350	-20.1003	54°20.10	-20°06.02		
9	54.6373	-19.3912	54°38.24	-19°23.47		
10	54.9800	-19.2540	54°58.80	-19°15.24		
11	55.0685	-18.7393	55°04.11	-18°44.36		
12	55.4303	-18.6822	55°25.82	-18°40.93		
13	55.4076	-18.4134	55°24.46	-18°24.80		
14	55.1438	-17.7730	55°08.63	-17°46.38		
15	54.9505	-18.0303	54°57.03	-18°01.82		
16	54.9800	-17.1325	54°58.80	-17°07.95		
17	54.9406	-17.2011	54°56.44	-17°12.07		

HAR 4

	HAR 4						
	lat		lon		LAT	LON	
1		58.4869		-14.7537	58°29.21	-14°45.22	
2		58.0659		-14.7766	58°03.96	-14°46.59	
3		57.4928		-14.6851	57°29.57	-14°41.11	

4	56.9385	-14.5479	56°56.31	-14°32.87
5	56.5812	-14.3020	56°34.87	-14°18.12
6	55.5696	-15.4571	55°34.18	-15°27.42
7	55.5146	-15.7887	55°30.88	-15°47.32
8	55.3914	-15.9488	55°23.48	-15°56.93
9	55.2116	-16.7523	55°12.69	-16°45.14
10	55.2884	-16.8972	55°17.30	-16°53.83
11	55.4329	-16.8667	55°25.98	-16°52.00
12	55.5223	-16.6862	55°31.34	-16°41.17
13	55.5081	-17.5842	55°30.49	-17°35.05
14	55.5656	-17.6744	55°33.94	-17°40.46
15	55.2221	-18.0232	55°13.32	-18°01.39
16	55.3183	-18.2793	55°19.10	-18°16.76
17	55.6856	-17.9905	55°41.14	-17°59.43
18	55.7960	-17.8706	55°47.76	-17°52.23
19	56.4973	-17.7834	56°29.84	-17°47.00
20	56.5994	-17.8215	56°35.97	-17°49.29
21	56.6983	-17.6308	56°41.90	-17°37.85
22	56.7509	-17.3955	56°45.05	-17°23.73
23	56.8948	-17.1325	56°53.69	-17°07.95
24	56.9167	-16.7780	56°55.00	-16°46.68
25	57.1904	-16.7094	57°11.42	-16°42.56
26	57.1532	-15.7887	57°09.19	-15°47.32
27	57.2708	-15.3942	57°16.25	-15°23.65
28	57.6188	-15.3054	57°37.13	-15°18.32
29	57.8415	-15.3104	57°50.49	-15°18.63
30	57.9537	-15.4859	57°57.22	-15°29.15
31	58.0668	-15.4376	58°04.01	-15°26.26
32	58.2131	-15.4859	58°12.79	-15°29.15
33	58.3882	-15.2392	58°23.29	-15°14.35
34	58.3628	-15.1350	58°21.77	-15°08.10
35	58.5018	-14.9024	58°30.11	-14°54.14
36	58.4869	-14.7537	58°29.21	-14°45.22

HAR 5

	HAR 5					
	lat	lon	LAT	LON		
1	55.8531	-19.9630	55°51.19	-19°57.78		
2	55.4368	-19.7457	55°26.21	-19°44.74		
3	55.3361	-20.2375	55°20.17	-20°14.25		
4	55.4855	-20.7236	55°29.13	-20°43.41		
5	55.7856	-20.4548	55°47.14	-20°27.29		
6	55.8531	-19.9630	55°51.19	-19°57.78		

2. EXISTING FISHING AREA: COORDINATES OF JOSEPHINE SEAMOUNT (JOS 1)

JOS 1

	JOS 1					
	Lat	lon	LAT	LON		
1	37.0621	-14.1703	37°03.73	-14°10.22		
2	36.7150	-14.1044	36°42.90	-14°06.26		
3	36.5521	-14.1854	36°33.12	-14°11.13		
4	36.5622	-14.2668	36°33.73	-14°16.01		
5	36.7029	-14.5385	36°42.17	-14°32.31		
6	36.8795	-14.5560	36°52.77	-14°33.36		
7	37.0560	-14.2415	37°03.36	-14°14.49		
8	37.0621	-14.1703	37°03.73	-14°10.22		

3. EXISTING FISHING AREA: COORDINATES OF MID-ATLANTIC (MAR 1 – 5)

MAR 1

	MAR 1				
	Lat	lon	LAT	LON	
1	57.1717	-33.3419	57°10.30	-33°20.51	
2	57.0976	-33.1241	57°05.85	-33°07.45	
3	56.7293	-33.4885	56°43.76	-33°29.31	
4	56.4943	-33.5696	56°29.66	-33°34.18	
5	56.3731	-34.0165	56°22.39	-34°00.99	
6	56.5289	-34.2443	56°31.73	-34°14.66	
7	56.7449	-34.1446	56°44.69	-34°08.68	
8	57.1517	-33.5070	57°09.10	-33°30.42	
9	57.1717	-33.3419	57°10.30	-33°20.51	

MAR 2

	MAR 2					
	Lat	lon	LAT	LON		
1	44.7495	-25.2187	44°44.97	-25°13.12		
2	44.4873	-24.9684	44°29.24	-24°58.10		
3	44.3749	-25.2867	44°22.50	-25°17.20		
4	44.5689	-25.4261	44°34.13	-25°25.57		
5	44.7977	-25.3331	44°47.86	-25°19.99		
6	44.7495	-25.2187	44°44.97	-25°13.12		

MAR 3

	MAR 3				
	Lat	lon	LAT	LON	
1	45.6840	-27.2571	45°41.04	-27°15.42	
2	45.4763	-27.1426	45°28.58	-27°08.56	
3	45.4286	-27.4180	45°25.72	-27°25.08	
4	45.2023	-27.6218	45°12.14	-27°37.31	
5	45.1872	-27.7613	45°11.23	-27°45.68	
6	45.4913	-27.8757	45°29.48	-27°52.54	

7	45.6690	-27.6683	45°40.14	-27°40.10
8	45.6690	-27.2571	45°40.14	-27°15.42
9	45.6840	-27.2571	45°41.04	-27°15.42

MAR 4

		MAR 4		
	lat	lon	LAT	LON
1	46.3844	-27.6218	46°23.06	-27°37.31
2	46.0528	-27.6469	46°03.17	-27°38.81
3	46.0528	-27.9186	46°03.17	-27°55.12
4	46.3992	-27.9186	46°23.95	-27°55.12
5	46.3992	-27.6683	46°23.95	-27°40.10
6	46.3844	-27.6218	46°23.06	-27°37.31

MAR 5

	MAR 5					
	lat	lon	LAT	LON		
1	47.5556	-27.4395	47°33.34	-27°26.37		
2	47.2919	-27.3036	47°17.51	-27°18.21		
3	47.2919	-27.8042	47°17.51	-27°48.25		
4	47.4638	-27.9437	47°27.83	-27°56.62		
5	47.7243	-27.8042	47°43.46	-27°48.25		
6	47.5556	-27.4859	47°33.34	-27°29.16		
7	47.5556	-27.4395	47°33.34	-27°26.37		

4. EXISTING FISHING AREA: COORDINATES OF BARENTS SEA (BAR 1)

BAR 1

	BAR 1				
	lat	lon	LAT	LON	
1	74.1356	41.0604	74°08.14	41°03.62	
2	73.7439	41.3600	73°44.63	41°21.60	
3	73.4273	41.0317	73°25.64	41°01.90	
4	73.1143	40.7075	73°06.86	40°42.45	
5	72.6406	40.5967	72°38.44	40°35.80	
6	72.1881	40.5433	72°11.29	40°32.60	
7	72.2545	39.7799	72°15.27	39°46.79	
8	72.6810	38.8237	72°40.86	38°49.42	
9	73.0749	37.6254	73°04.49	37°37.52	
10	73.3730	36.6445	73°22.38	36°38.67	
11	73.6367	35.3640	73°38.20	35°21.84	
12	73.9028	34.1123	73°54.17	34°06.74	
13	73.9778	33.7019	73°58.67	33°42.11	
14	74.2908	35.0644	74°17.45	35°03.86	
15	74.5760	36.0207	74°34.56	36°01.24	

16	74.9065	36.9441	74°54.39	36°56.65
17	74.9377	37.0000	74°56.26	37°00.00
18	75.1947	37.0000	75°11.68	37°00.00
19	75.5264	37.5368	75°31.58	37°32.21
20	75.8002	38.0000	75°48.01	38°00.00
21	77.3222	38.0000	77°19.33	38°00.00
22	77.1900	39.0197	77°11.40	39°01.18
23	77.0770	40.1494	77°04.62	40°8.96
24	76.9570	41.5452	76°57.42	41°32.71
25	76.8570	42.9472	76°51.42	42°56.83
26	76.8138	43.9780	76°48.828	43°58.68
27	76.6350	43.6305	76°38.10	43°37.83
28	76.3275	43.2220	76°19.65	43°13.32
29	76.1361	43.0563	76°08.16	43°03.37
30	76.0200	42.0669	76°01.20	42°04.01
31	75.5715	42.1034	75°34.29	42°06.20
32	75.0994	39.5952	75°05.96	39°35.71
33	74.1356	41.0604	74°08.14	41°03.62

5. EXISTING FISHING AREA: COORDINATES OF REYKJANES RIDGE

	Reykjanes Ridge				
	lat	lon	LAT	LON	
1	60.9844	-27.0000	60°59.07	-27°00.00	
2	60.8811	-27.4432	60°52.86	-27°26.59	
3	60.8893	-27.6897	60°53.36	-27°41.38	
4	60.9592	-27.8432	60°57.55	-27°50.59	
5	61.0295	-27.7756	61°01.77	-27°46.53	
6	61.1569	-28.0560	61°09.41	-28°03.36	
7	61.1901	-28.0221	61°11.41	-28°01.33	
8	60.9844	-27.0000	60°59.07	-27°00.00	

ANNEX IV

TECHNICAL MEASURES APPLICABLE IN THE NEAFC REGULATORY AREA

1. LANDING OBLIGATION

It is prohibited to discard or release catches from the NEAFC Regulatory Area of the species listed below:

(a)	species listed in Annex I.1),	
(b)	haddock,	
(c)	cod,	
(d)	whiting,	
(e)	saithe in ICES subareas 3-14,	
(f)	anglerfish,	
(g)	megrims,	
(h)	common sole,	
(i)	hake,	
(j)	Norway lobster,	
(k)	plaice,	
(1)	pollack,	
(m)	horse mackerel,	
(n)	ling,	
(o)	greater Argentine,	
(p)	tusk,	
(q)	blue ling,	

- (r) Greenland halibut,
- (s) boarfish,
- (t) black scabbardfish,
- (u) alfonsinos,
- (v) roundnose grenadier, and
- (w) red seabream.

2. MINIMUM CONSERVATION REFERENCE SIZES IN THE NEAFC REGULATORY AREA

Species	NEAFC
Haddock (Melanogrammus aeglefinus)	30 cm
Ling (Molva molva)	63 cm
Blue ling (Molva dipterygia)	70 cm
Mackerel (Scomber spp.)	30 cm
Herring (Clupea harengus)	20 cm

3. MESH SIZES IN THE NEAFC REGULATORY AREA

3.1. Baseline mesh sizes for towed gear

The following codend mesh sizes and associated conditions apply in the NEAFC Regulatory Area:

Codend mesh size	Geographical areas	Conditions
At least 100 mm	Whole area	None
At least 35 mm	Whole area	Directed fishing for blue whiting
	and 2	Directed fishing for Northern prawn (<i>Pandalus borealis</i>) A sorting grid with a maximum bar spacing of 22 shall be fitted
At least 16 mm	Whole area	Directed fishing for mackerel, capelin (1) and Argentines

A vessel shall be deemed to be fishing for capelin if it has capelin on board which exceeds 50 % by weight of the total amount of capelin and other species on board.

6250/24 LO/If 86
LIFE.2 **LIMITE EN**

3.2. Baseline mesh sizes for static nets

The following mesh sizes for static nets and associated conditions apply in the NEAFC Regulatory Area:

Mesh size	Geographical areas	Conditions
At least 220 mm	Whole area	None

4. MEASURES TO ENSURE THE SUSTAINABILITY OF REDFISH IN THE IRMINGER SEA AND ADJACENT WATERS

4.1. All fishing activities shall be prohibited in the area bounded by following coordinates measured according to the WGS84 system:

Latitude	Longitude
63° 00'	- 30° 00'
61° 30'	- 27° 35'
60° 45'	- 28° 45'
62° 00'	- 31° 35'
63° 00'	- 30° 00'

- 4.2. Unless in case of force majeure, fishing vessels with catches on board of shallow pelagic and deep pelagic beaked redfish (*Sebastes mentella*) stocks from the Irminger Sea and adjacent waters (ICES subareas 5, 12 and 14, and NAFO subareas 1 and 2) are prohibited from entering Union ports.
- 4.3. Union fishing vessels are prohibited from participating in transhipment operations involving the stocks referred to in paragraph 4.2.

5. SPECIAL RULES FOR THE PROTECTION OF BLUE LING IN ICES SUBAREA 14

All fishing with bottom contacting gear (bottom trawl, longline and gillnet) is prohibited in the period from 15 February to 15 April in the area bounded by *the* following co- ordinates, which shall be measured according to the WGS84 system:

60°58.76' N - 27°27.32' W

60°56.02' N - 27°31.16' W

60°59.76' N - 27°43.48' W

61°03.00' N - 27°39.41' W

- 6. MEASURES FOR THE REDFISH FISHERY IN INTERNATIONAL WATERS OF ICES SUB-AREAS
 1 AND 2
 - 6.1. Member States shall ensure that scientific information is collected by scientific observers on board vessels flying their flag. As a minimum, the information collected shall include representative data on sex, age and length composition by depths. This information shall be reported to ICES by the competent authorities in the Member States.
 - 7. ROCKALL HADDOCK BOX IN ICES SUB-AREA 6

All fishing, except with longlines, shall be prohibited in the areas enclosed by sequentially joining with rhumb lines the following coordinates, which shall be measured according to the WGS84 system:

- 57°00′ N, 15°00′ W
- 57°00′ N, 14°00′ W
- 56°30′ N, 14°00′ W
- 56°30′ N, 15°00′ W

8. CLOSED AREAS FOR THE PROTECTION OF VULNERABLE MARINE ECOSYSTEMS

It shall be prohibited to conduct bottom trawling and fishing with static gear, including bottom set gillnets and bottom set longlines, within the following areas sequentially joining with rhumb lines the following coordinates, which shall be measured according to the WGS84 system:

6250/24 LO/lf 88
LIFE.2 **LIMITE EN**

- (a) Northern MAR Area:
- 59°45′ N, 33°30′ W
- 57°30′ N, 27°30′ W
- 56°45′ N, 28°30′ W
- 59°15′ N, 34°30′ W
- 59°45′ N, 33°30′ W
- (b) Middle MAR Area (Charlie-Gibbs Fracture zone and Subpolar Frontal Region):
- 53°30′ N, 38°00′ W
- 53°30′ N, 36°49′ W
- 55°04.53′ N, 36°49′ W
- 54°58.99′ N, 34°41.36′ W
- 54°41.18′ N, 34°00′ W
- 53°30′ N, 34°00′ W
- 53°30′ N, 30°00′ W
- 51°30′ N, 28°00′ W
- 49°00′ N, 26°30′ W
- 49°00′ N, 30°30′ W
- 51°30′ N, 32°00′ W
- 51°30′ N, 38°00′ W
- 53°30′ N, 38°00′ W
- (c) Southern MAR Area:
- 44°30′ N, 30°30′ W
- 44°30′ N, 27°00′ W
- 43°15′ N, 27°15′ W
- 43°15′ N, 31°00′ W
- 44°30′ N, 30°30′ W
- (d) Altair Seamount:
- 45°00′ N, 34°35′ W
- 45°00′ N, 33°45′ W
- 44°25′ N, 33°45′ W

- 44°25′ N, 34°35′ W
- 45°00′ N, 34°35′ W

(e) Antialtair Seamount:

- 43°45′ N, 22°50′ W
- 43°45′ N, 22°05′ W
- 43°25′ N, 22°05′ W
- 43°25′ N, 22°50′ W
- 43°45′ N, 22°50′ W

(f) Hatton Bank:

- 59°26′ N, 14°30′ W
- 59°12′ N, 15°08′ W
- 58°34′ N, 16°47′ W
- 58°29′ N, 17°25′ W
- 58°30′ N, 17°52′ W
- 58°03′ N, 17°52′ W
- 58°03′ N, 17°30′ W
- 57°55′ N, 17°30′ W
- 57°45′ N, 19°15′ W
- 58°11.15′ N, 18°57.51′ W
- 58°11.57′ N, 19°11.97′ W
- 58°27.75′ N, 19°11.65′ W
- 58°39.09′ N, 19°14.28′ W
- 58°38.11′ N, 19°01.29′ W
- 58°53.14′ N, 18°43.54′ W
- 59°00.29′ N, 18°01.31′ W
- 59°08.01′ N, 17°49.31′ W
- 59°08.75′ N, 18°01.47′ W
- 59°15.16′ N, 18°01.56′ W
- 59°24.17′ N, 17°31.22′ W
- 59°21.77′ N, 17°15.36′ W
- 59°26.91′ N, 17°01.66′ W

- 59°42.69′ N, 16°45.96′ W
- 59°20.97′ N, 15°44.75′ W
- 59°21′ N, 15°40′ W
- 59°26′ N, 14°30′ W

(g) Northwest Rockall:

- 57°00′ N, 14°53′ W
- 57°37′ N, 14°42′ W
- 57°55′ N, 14°24′ W
- 58°15′ N, 13°50′ W
- 57°57′ N, 13°09′ W
- 57°50′ N, 13°14′ W
- 57°57′ N, 13°45′ W
- 57°49′ N, 14°06′ W
- 57°29′ N, 14°19′ W
- 57°22′ N, 14°19′ W
- 57°00′ N, 14°34′ W
- 56°56′ N, 14°36′ W
- 56°56′ N, 14°51′ W
- 57°00′ N, 14°53′ W

(h) Southwest Rockall (Empress of Britain Bank):

Area 1

- 56°24′ N, 15°37′ W
- 56°21′ N, 14°58′ W
- 56°04′ N, 15°10′ W
- 55°51′ N, 15°37′ W
- 56°10′ N, 15°52′ W
- 56°24′ N, 15°37′ W

Area 2

- 55°56.90 N -16°11.30 W
- 55°58.20 N -16°11.30 W
- 55°58.30 N -16°02.80 W

- 55°56.90 N -16°02.80 W
- 55°56.90 N -16°11.30 W

Area 3

- 55°49.90 N -15°56.00 W
- 55°48.50 N -15°56.00 W
- 55°48.30 N -15°50.60 W
- 55°49.60 N -15°50.60 W
- 55°49.90 N -15°56.00 W

(i)

- (j) Edora's bank
- 56°26.00 N -22°26.00 W
- 56°28.00 N -22°04.00 W
- 56°16.00 N -21°42.00 W
- 56°05.00 N -21°40.00 W
- 55°55.00 N -21°47.00 W
- 55°45.00 N -22°00.00 W
- 55°43.00 N -23°14.00 W
- 55°50.00 N -23°16.00 W
- 56°05.00 N -23°06.00 W
- 56°18.00 N -22°43.00 W
- 56°26.00 N -22°26.00 W

(k) Southwest Rockall Bank

Area 1

- 55°58.16 N -16°13.18 W
- 55°58.24 N -16°02.56 W
- 55°54.86 N -16°05.55 W
- 55°58.16 N -16°13.18 W

Area 2

- 55°55.86 N -15°40.84 W
- 55°51.00 N -15°37.00 W
- 55°47.86 N -15°53.81 W
- 55°49.29 N -15°56.39 W

— 55°55.86 N -15°40.84 W

(l) Hatton-Rockall Basin

Area 1

- 58°00.15 N-15°27.23 W
- 58°00.15 N -15°38.26 W
- 57°54.19 N -15°38.26 W
- 57°54.19 N -15°27.23 W
- 58°00.15 N -15°27.23 W

Area 2

- 58°06.46 N -16°37.15 W
- 58°15.93 N -16°28.46 W
- 58°06.77 N -16°10.40 W
- 58°03.43 N -16° 10.43 W
- 58°01.49 N -16°25.19 W
- 58°02.62 N -16°36.96 W
- 58°06.46 N -16°37.15 W

(m) Hatton Bank 2

Area 1

- 57°51.76 N -18°05.87 W
- 57°55.00 N -17°30.00 W
- -- 58°03.00 N -17°30.00 W
- 57°53.10 N -16°56.33 W
- 57°35.11 N -18°02.01 W
- 57°51.76 N -18°05.87 W

Area 2

- 57°59.96 N -19°05.05 W
- 57°45.00 N -19°15.00 W
- 57°50.07 N -18°23.82 W
- 57°31.13 N -18°21.28 W
- 57°14.09 N -19°28.43 W
- 57°02.21 N -19°27.53 W

- 56°53.12 N -19°28.97 W
- 56°50.22 N -19°33.62 W
- 56°46.68 N -19°53.72 W
- 57°00.04 N -20°04.22 W
- 57°10.31 N -19°55.24 W
- 57°32.67 N -19°52.64 W
- 57°46.68 N -19°37.86 W
- 57°59.96 N -19°05.05 W
- (n) Logachev Mounds:
- 55°17′ N, 16°10′ W
- 55°34′ N, 15°07′ W
- 55°50′ N, 15°15′ W
- 55°33′ N, 16°16′ W
- 55°17′ N, 16°10′ W
- (o) West Rockall Mound:
- 57°20′ N, 16°30′ W
- 57°05′ N, 15°58′ W
- 56°21′ N, 17°17′ W
- 56°40′ N, 17°50′ W
- 57°20′ N, 16°30′ W

ANNEX V

NOTIFICATION AND AUTHORISATION OF FISHING VESSELS

1. NOTIFICATION MESSAGE

Data element	Mandatory /Optional	Remarks
Vessel name	M	Name of the vessel
Radio call sign	M	International radio call sign of the vessel
Flag State	M	State where the vessel is registered
Vessel IMO Number	M^3	IMO/UVI number of the vessel
Internal Reference Number	O^1	Unique Contracting Party vessel number as flag State 3-alpha country code followed by number
External Registration Number	M	The side number of the vessel
Port name	О	Port of registration
Vessel owner	M^2	Responsible for using the vessel
Vessel charterer	M^2	Responsible for using the vessel
Vessel type	О	FAO vessel type code
Vessel gear	О	FAO statistical classification of fishing gear
Vessel capacity in GT	M	Vessel capacity in accordance with the London convention ICTM-69
Vessel length overall	M	Length overall in meters
Vessel power	M	Engine power in kilowatts
Limited authorisation	О	Licence detail; authorisation subject to specific restrictions on operation in the R.A., "Y" or "N"

¹ CFR number

² Whichever one is appropriate

³ Mandatory for vessels subject to IMO Resolution A.1078 (28)

2. WITHDRAWAL MESSAGE

Data element	Mandatory / Optional	Remarks
Radio call sign	M	International radio call sign of the vessel
Vessel IMO number	О	IMO/UVI Number of the vessel
Internal reference number	О	Unique Contracting Party vessel number as flag State 3-alpha country code followed by number
External registration number	О	The side number of the vessel
Vessel name	О	Name of the vessel
Start date	M	Licence detail; the first date as from which the withdrawal takes effect

3. LIMITATION MESSAGE

Data element	Mandatory / Optional	Remarks
Radio call sign	M	International radio call sign of the vessel
Vessel IMO Number	О	IMO number of the vessel
Internal reference number	О	Unique Contracting Party vessel number as flag State 3-alpha country code followed by number
External registration number	О	The side number of the vessel
Vessel name	О	Name of the vessel
Start date	M	Date on which the limitation starts
End date	M	Date on which the limitation ends
Species name	O^1	The species for which the directed fisheries limitation applies; if species is omitted limitation applies to all species
Relevant Area	O^1	ICES code for the relevant area for which the limitation applies, if area is omitted the limitation applies to the whole Regulatory Area

¹ Whichever is appropriate

4. AUTHORISATION MESSAGE

Data element	Mandatory /Optional	Remarks
Radio call sign	M	International radio call sign of the vessel
Vessel IMO number	О	IMO Number of the vessel
Internal reference number	О	Unique Contracting Party vessel number as flag State 3-alpha country code followed by number
External registration number	О	The side number of the vessel
Vessel name	0	Name of the vessel
Date of issue	О	Date on which the authorisation is issued
Start date	M	Date on which the authorisation starts
End date	M	Date on which the authorisation ends
Regulated resources	M	Regulated resources separated by a space, for which the authorisation applies; XDS for deep-sea species

5. SUSPENSION MESSAGE

Data element	Mandatory /Optional	Remarks	
Radio call sign	M	International radio call sign of the vessel	
Vessel IMO number	O	IMO Number of the vessel	
Internal reference number	O	Unique Contracting Party vessel number as flag State 3-alpha country code followed by number	
External registration number	О	The side number of the vessel	
Vessel name O N		Name of the vessel	
Start date M Date on which the authorisation is terminated		Date on which the authorisation is terminated	
1		Licence detail; regulated resources, separated by a space, for which the termination of authorisation applies; XDS for deep-sea species	

The list of codes of main fishing vessel types, main vessel activities, main gear types and main categories of gear devices and attachments *shall be* in accordance with the NEAFC Master Data Register available at https://www.neafc.org/mdr.

ANNEX VI PRODUCTION LOGBOOK

Data element:	Field code	Mandatory /Optional	Remarks:		
1. Vessel identity					
IMO resolution	A.1078		nired, where IMO is not applicable (for vessels under r the Contracting Party internal reference number or		
Radio call sign	RC	M	Vessel registration detail; international radio call sign		
Vessel IMO		C	IMO number of the vessel		
number			A vessel identifier in addition to radio call sign is required. Vessels with an IMO number must use this number.		
Contracting			Vessel registration detail; unique Contracting Party vessel number		
Party Internal reference number	IR	М	A vessel identifier in addition to radio call sign is required. For vessels without an IMO number Contracting Party Internal reference number may be used as a second identifier.		
Vessel external registration number	XR	С	Vessel registration detail; the side number of the vessel or IMO number in the absence of a side number		
Vessel name	NA	О	Vessel registration detail; name of the vessel		
2. Information	on prod	uction			
Date	DA	M	Activity detail; date of production		
Quantity produced	QP		Activity detail; quantity produced by species per day		
Species name		M	FAO species code		
Quantity		M	Total product weight in kilogrammes		
Product form		M	Product form code		
Quantity		M	Product weight in kilogrammes		
			Product form code and weight of the product: use as		

6250/24 LO/lf 99
LIFE.2 **LIMITE EN**

Data element:	Field code	Mandatory /Optional	Remarks:
			many pairs as needed to cover all products
Cumulative production of the period	AP		Activity detail; total quantity produced since the entry into the Regulatory Area by species
Species name		M	FAO species code
Quantity		M	Total product weight in kilogrammes
Product form		M	Product form code
Quantity		M	Product weight of the product in kilogrammes
			Product form code and weight of the product: use as many pairs as needed to cover all products
3. Information	on pack	king	
Species name	SN	0	Activity detail; the 3-alpha FAO code of the species
Product code	PR	0	Activity detail; product code
Type of packing	TY	О	Activity detail; type of packing
Unit weight	NE	О	Activity detail; net product weight in kilogrammes
Number of units	NU	О	Activity detail; number of units packed
4.Information	on trans	shipments by reco	eiver
Date and time		M	Date and time of completion the transhipment
Transhipped catches		M	Activity detail; actual quantity by species on-loaded,
Species		M	FAO species code
Quantity		M	Live weight in kilogrammes
Location		М	Position where the transhipment operation ended. Coordinates Reported in DD to 3 decimal places in WGS84
Transhipped from		М	Radio call sign of donor vessel
Quantity on board		М	Activity detail; total quantity by species on board after the transhipment,

Data element:	Field code	Mandatory /Optional	Remarks:
Species		M	FAO species code
Quantity		M	Live weight in kilogrammes
Master	MA	M	Masters name and address
5. Port of landi	ng repo	rt	
Туре		M	ARRIVAL
Predicted Date and Time		М	Estimated date and time UTC for the coming to port
Port		M	Name of port where transhipment/landing will take place.
			(ISO alpha-2 country code + 3 letter port code based on UN/LOCODE)
Landing Site		С	Name of the buyer or other specifications describing exactly where in the port the landing will take place.
			Mandatory If available
Quantity on board		М	Quantity by species on board - each species to be entered separately
Species		M	FAO species code
Quantity		M	Live weight in kilogrammes
Size class		0	Code for size distribution
Stock code		С	Code for the species stock
			Mandatory if the catches caught belong to a stock as listed in NEAFC Recommendation 02:2011 (as amended).
Quantity to be landed		M	Quantity by species on board - each species to be entered separately
Species		M	FAO species code
Quantity		M	Live weight in kilogrammes
Size class		0	Code for size distribution
Stock code		C	Code for the species stock
			Mandatory if the catches caught belong to a stock as listed in NEAFC Recommendation 02:2011 (as amended).

The relevant code lists shall be in accordance with the NEAFC Master Data Register available at https://www.neafc.org/mdr.

ANNEX VIa

LIST OF CODES OF PRODUCT FORM, TYPE OF PACKING, TYPE OF CONTAINER AND TYPE OF PROCESSING TO BE USED IN PRODUCTION LOGBOOK

1. The form or presentation of a processed resource's cut or part

Code	Presentation	Description
CBF	Cod butterfly (escalado)	HEA with skin on, spine on, tail on
CLA	Claws	Claws only
DWT	ICCAT code	Gilled, gutted, part of head off, fins off
FIA	Filleted without skin, without belly	FIS without belly
FIL	Filleted	HEA + GUT + TLD + bones off Each fish originates two fillets
FIS	Filleted and skinned fillets	FIL+SKI Each fish originates two fillets not joined by any part
FMF	Fish meal	Fish meal from whole fish
FSB	Filleted with skin and bones	Filleted with skin and bones on
FSP	Filleted skinned with pinbone	Filleted with skin removed and pinbone on
GHT	Gutted headed and tailed	GUH+TLD
GUG	Gutted and gilled	Guts and gills removed
GUH	Gutted and headed	Guts and head removed

Code	Presentation	Description	
GUL	Gutted liver in	GUT without removing liver parts	
GUS	Gutted headed and skinned	GUH+SKI	
GUT	Gutted	All guts removed	
HEA	Headed	Heads off	
HED	Heads	Heads only	
HET	Headed and tailed	Heads and tails off	
JAP	Japanese cut	Transversal cut removing all parts from head to belly	
JAT	Tailed Japanese cut	Japanese cut with tail removed	
LAP	Lappen	Double fillet, HEA, skin + tails + fins ON	
LGS	Leg section	Legs in section (crab)	
LVR	Liver	Liver only.	
		In case of collective presentation* use code LVR-C	
ОТН	Other	Any other presentation	
ROE	Roe (s)	Roe(s) only.	
		In case of collective presentation* use code ROE-C	
SAD	Salted dry	Headed with skin on, spine on, tail on and salted dry	
SAL	Salted wet light	CBF + salted	

Code	Presentation	Description	
SGH	Salted, gutted and headed	GUH + salted	
SGT	Salted gutted	GUT+salted	
SKI	Skinned	Skin off	
SUR	Surimi	Surimi	
TAL	Tail	Tails only	
TLD	Tailed	Tail off	
TNG	Tongue	Tongue only.	
		In case of collective presentation* use code TNG-C	
TUB	Tube only	Tube only (Squid)	
WHL	Whole	No processing	
WNG	Wings	Wings only	

2. The type of packaging or container in where the resource is

Code	Name	Туре	Description
BGS	Bags	Packaging	Catch delivered in bags
BLC	Blocks	Packaging	Catch delivered in blocks
вох	Boxes	Packaging	Catch delivered in boxes
BUL	Bulk Fish	Packaging	Catch delivered in bulk

Code	Name	Type	Description
CRT	Cartons	Packaging	Catch delivered in cartons
CNT	Containers	Container	Catch delivered in containers
CSW	Chilled Sea Water Tanks	Container	Catch delivered in sea water tank cooled by adding ice (fixed or portable)
FOO	Fish Oil Other	Container	Fish oil delivered in any other container
FOT	Fish Oil Tank	Container	Fish oil delivered in tanks specifically for oil
RSW	Refrigerated Sea Water Tanks	Container	Catch delivered in mechanically refrigerated sea water tank (fixed or portable)
TNK	Tank	Container	Catch delivered in tanks not covered by other descriptions

3. The state of processing of the resource

Code	Description
FRE	Fresh
FRZ	Frozen
ОТН	Any other processing

ANNEX VII RECORDING OF CATCH AND FISHING EFFORT

1. ELECTRONIC LOGBOOK

1.1. Fishing Activity Reports

Data used in the creation or correction of Fishing Activity Reports and to be exchanged based on the NEAFC FLUX Fishing Activities ERS Implementation Document adopted by NEAFC.

a) Fishing Activity Reports: header data

Data to be included in all Fishing Activity Reports

Data element	Status (M = Mandatory O = Optional C = Compulsory if applicable)	Remarks
Report details		
Report identification	M	Unique identification of the Fishing Activity Report
Report type	M	NOTIFICATION is a report of a future activity; DECLARATION is a report of a past activity.
Purpose	M	Creation or correction of a report
Referenced report identifier	С	The report identifier of report that is being corrected In case of a correction of an accepted report
Originating FMC	M	ISO 3 letter country code of the Flag-State FMC
Acceptance	M	The date and time of acceptance of the information in the FMC
FMC marker	С	FMC marking
		In case the report has been delayed, corrected/cancelled or generated manually by the FMC
Creation	M	The date and time of the creation of the report by the FMC
Sequence number	О	Serial number of messages sent from a vessel to the final destination (XNE).

Data element	Status (M = Mandatory O = Optional C = Compulsory if applicable)	Remarks
		It is unique for each vessel for a calendar year. At the beginning of the current year this value will be reset to 1 for each vessel and will increment at the sending of each message.
Fishing trip information		All activities have a reference to the fishing trip
RA trip identifier	О	The unique identifier for the current trip in the NEAFC RA
Contracting Party Internal Trip ID	О	Fishing trip ID according to the definition of a Contracting Party
Vessel details		Radio Call sign and IMO number is required. Where IMO is not applicable (for Vessels under IMO resolution A.1078 (28)), use of either CP Internal reference number or Vessel external registration is required.
Radio call sign	M	International radio call sign
Vessel IMO number	С	IMO number of the vessel <i>If available</i>
Contracting Party Internal reference number	M	CFR number
Vessel external registration	С	Side number of the vessel
number		Where IMO is not applicable (for Vessels under IMO resolution A.1078 (28)), use of either CP Internal reference number or Vessel external registration is required.
Vessel name	0	Name of the vessel
Vessel flag	M	ISO 3 letter country code of the Flag-State
Masters name	M	Name of the master of the vessel
Vessel transmission date and time	M¹	Date and time of transmission from the vessel
Vessel transmission position	С	Position of vessel at time of transmission Mandatory for Notification of AREA ENTRY

_

6250/24 LO/lf 108
LIFE.2 **LIMITE EN**

Not applicable for version 1 of the FLUX FA Implementation Document.

1.2. Fishing activity report types

a) Prior notification of entry

Data used in the creation or correction of a prior notification of entry

Element name	Status (M = Mandatory O = Optional C = Compulsory if applicable)	Remarks
Туре	M	AREA_ENTRY
Management Area	M	RFMO Area the vessel is entering
Quantity on board	M	Quantity on board by species at time of transmission
Species	M	FAO species code; NIL catches shall be recorded using FAO species code MZZ
Quantity	M	Live weight in kilogrammes. NIL catches shall be recorded using quantity = 0
Size class	О	Code for size distribution
Stock code	C	Code for the species stock
		Mandatory if the catches caught belong to a stock as listed in NEAFC Recommendation 02:2011 (as amended)
Planned activity	M	Reason for entry
Activity detail	C	Information related to the predicted start of activities
		Mandatory in case the planned activity is fishing or transhipment
Predicted date and time	0	Estimated time of the start of the planned activity
Predicted location	0	Estimated position of the start of the planned activity. Coordinates reported in DD to three decimal places in WGS84
Relevant area	О	The <i>ICES area</i> where the master intends to commence fishing.
Directed species	С	FAO species code of the target species of the trip.
		Mandatory where the planned activity is fishing

b) Fishing operation declaration

Element name	Status (M =	Remarks	
	Mandatory O = Optional		
	C = Compulsory if applicable)		
Туре	M	FISHING_OPERATION	
Date	С	Date when catches were taken or for which a NIL catch is reported	
		Mandatory in case of daily reporting or if no fishing operation took place	
Vessel activity	M	Main activity of the vessel	
Data for fishing operations reported as daily information	С	Mandatory where a fishing operation has taken place and they are reported per daily	
Geographical area	M	Fishing area (ICES statistical rectangle) where the fishing operation was conducted	
Relevant area	С	Management area where the catch was taken	
		Mandatory where specific management measures require it	
Duration	M	Duration of the fishing operation(s) in minutes	
Total number of hauls/fishing operations reported	M	For daily reporting number of fishing operations aggregated in the report	
Fishing gear	M	FAO Gear Code. Standard statistical classification of fishing gear	
Gear Characteristics	С		
Mesh size	С	Mesh size in mm	
		Mandatory where applicable	
Gear bar dimension	С	Gear bar dimension in millimetres (mm) – Used for the light opening in sorting grid	
		Mandatory where sorting grid is used in gear	
Gear	С	Gear dimension by length of gear – in metres	
dimension by Length		Mandatory for gill nets	
Number of	С	Number of gears used	
gears		Mandatory for trawls, beams, dredges, pots, hooks.	
Gear problems	С	Problem occurred while gear is deployed	
		Mandatory in case of gear problems	

Element name	Status (M = Mandatory O = Optional	Remarks	
	C = Compulsory if applicable)		
Partner vessel	С	Vessel from which gear the catches are pumped from or the pair fishing partner	
		Mandatory when pumping from another vessel's gear or when performing pair fishing.	
Role	M	The role of the partner vessel. E.g. pair fishing partner or pumping from the vessels gear	
Radio call sign	M	Radio call sign of the partner vessel	
Flag State	M	Flag state of the partner or pumping from vessel	
Catch retained on board	M	Catch retained on board per fishing operation/day by species.	
Species	М	FAO species code	
		NIL catches shall be recorded using FAO species code MZZ	
Quantity	M	Live weight in kilogrammes	
		NIL catches shall be recorded using quantity = 0	
Size class	О	Code for size distribution	
Stock code	С	Code for Stock specification Mandatory where the catches caught belong to a stock as listed in NEAFC Recommendation 02:2011 (as amended)	
Discards	C	Catch discarded per fishing operation/day by species.	
		Mandatory where discards occurred	
Reason	M	Reason for discard	
Species	M	FAO species code	
Quantity	M	Live weight in kilogrammes	
Size class	0	Code for size distribution	
Stock code	C	Code for Stock specification	
		Mandatory where the catches caught belong to a stock as listed in NEAFC Recommendation 02:2011 (as amended)	
Data for fishing operations reported per haul	С	Mandatory where a fishing operation has taken place and they are reported per haul	
Gear shot	M		
Start date and time	M	Date and Time at the start of fishing operation	
Start fishing	M	Position when the fishing operation starts; Coordinates reported in	

Element name	Status (M = Mandatory O = Optional	Remarks
	C = Compulsory if applicable)	
location	.	DD to three decimal places in WGS84.
Fishing depth at start	С	Depth of gear when fully shot, in metres. Mandatory if available
Bottom depth at start	С	Depth between the surface and the sea bed when gear is fully shot, in metres Mandatory if available
Relevant area	С	Management area where the catch was taken
		Mandatory where specific management measures require it
Duration	M	Duration of the fishing operation in minutes
Fishing gear	M	FAO Gear Code. Standard statistical classification of fishing gear
Gear characteristics	M	
Mesh size	С	Mesh size in mm Mandatory where applicable
Gear bar dimension	С	Gear bar dimension in millimetres (mm) – Used for the light opening in sorting grid
		Mandatory where sorting grid is used in gear
Gear dimension by length	С	Gear dimension by length of gear – in metres Mandatory for gill nets
Gear dimension by number	С	Gear dimension by number Mandatory for trawls, beams, dredges, pots, hooks.
Gear problems	С	Problem occurred while gear is deployed Mandatory in case of gear problems
Gear retrieval	M	manually in case of gear problems
End date/time	M	Timestamp at end of fishing operation
End location	M	Position when the fishing operation ends Coordinates reported in DD to three decimal places in WGS84
Fishing depth at end	С	Depth of gear before the start of hauling. Mandatory where specific management measures require it
Bottom depth at end	С	Depth between the surface and the sea bed at before the start of hauling Mandatory where specific management measures require it
Partner vessel	С	
Role	M	The role of the partner vessel. E.g. Pair fishing partner or pumping from another vessels gear
Radio call sign	M	Radio call sign of the partner vessel Mandatory when pumping from another vessel's gear or when performing pair fishing.

Element name	Status (M =	Remarks	
	Mandatory O = Optional C = Compulsory if		
	applicable)		
Flag State	M	Flag state of the partner or pumping from vessel	
Catch retained on board	M	Catch retained on board per fishing operation/day by species	
Species	М	FAO species code	
		NIL catches shall be recorded using FAO species code MZZ	
Quantity	M	Live weight in kilogrammes; NIL catches shall be recorded using quantity = 0	
Size class	О	Code for size distribution	
Stock code	С	Code for Stock specification	
		Mandatory where the catches caught belong to a stock as listed in NEAFC Recommendation 02:2011 (as amended)	
Discards	С	Catch discarded per fishing operation/day by species. Mandatory where discards occurred	
Reason	M	Reason for discard	
Species	M	FAO species code	
Quantity	M	Live weight in kilogrammes	
Size class	О	Code for size distribution	
Stock code	С	Code for stock specification	
		Mandatory where the catches caught belong to a stock as listed in NEAFC Recommendation 02:2011 (as amended)	

c) Donor transhipment notification

Data used in the creation or correction of a donor transhipment notification

Data element	Status (M = Mandatory O = Optional C = Compulsory if applicable)	Remarks	
Туре	M	TRANSHIPMENT	
Predicted date and time	0	Estimated date and time for the start of transhipment	
Predicted location	0	Predicted position where the transhipment operation will take place. Coordinates reported in DD to three decimal places in	

Data element	Status (M = Mandatory O = Optional	Remarks
	C = Compulsory if applicable)	
		WGS84
Catch on board	M	Catch on board (prior to transhipment) - each species to be entered separately
Species	M	FAO species code
Quantity	M	Live weight in kilogrammes
Size class	О	Code for size distribution
Stock code	С	The code for the species stock Mandatory if the catches caught belong to a stock as listed in NEAFC Recommendation 02:2011 (as amended).
Transhipped catches	M	Quantities to be off-loaded by species - each species to be entered separately
Species	M	FAO species code
Quantity	M	Live weight in kilogrammes
Size class	О	Code for size distribution
Stock code	С	The code for the species stock Mandatory if the catches caught belong to a stock as listed in NEAFC Recommendation 02:2011 (as amended).
Transhipped to	M	Receiving Vessel details
Radio Call Sign	M	Radio call sign of the receiving vessel
Flag State	M	Flag state of the receiving vessel.

d) Receiver transhipment declaration

Data used in the creation or correction of a receiver transhipment declaration

Element name	Status (M = Mandatory O = Optional C = Compulsory if applicable)	Remarks
Type	M	TRANSHIPMENT
Date and time	M	Date and time of completion the transhipment
Location	M	Position where the transhipment operation ended. Coordinates reported in DD to three decimal places in WGS84.
Transhipped catches	M	Actual quantity by species on-loaded

Element name	Status (M = Mandatory O = Optional C = Compulsory if applicable)	Remarks
Species	M	FAO species code
Quantity	M	Live weight in kilogrammes
Size class	О	Code for size distribution
Stock code	С	Mandatory if the catches caught belong to a stock as listed in NEAFC Recommendation 02:2011 (as amended)
Quantity on board	M	Total quantity by species on board after the transhipment
Species	M	FAO species code
Quantity	M	Live weight in kilogrammes
Size class	0	Code for size distribution
Stock code	С	Mandatory if the catches caught belong to a stock as listed in NEAFC Recommendation 02:2011 (as amended)
Transhipped from	M	Donor Vessel
Radio call sign	M	Radio call sign of the donor vessel
Flag State	M	Flag state of the donor vessel.

e) Prior notification of exit

Data used in the creation or correction of prior notification of exit

Element name	Status (M = Mandatory O = Optional C = Compulsory if applicable)	Remarks
Туре	M	AREA_EXIT
Predicted date and time	0	Estimated date and time of exit
Predicted position	0	Predicted position at the time of exit from the R.A. Coordinates reported in DD to three decimal places in WGS84.
Management Area	M	RFMO area the vessel is exiting
Catch on board	M	Estimated Total Quantity on board by species. i.e. The sum of what may have been reported as quantity on-board upon entry into the Regulatory Area, plus catches taken in the Regulatory area minus what may have been off loaded and or plus what may have been on-loaded for vessels taking part in transhipment operations as receiver.

Element name	Status (M = Mandatory O = Optional C = Compulsory if applicable)	Remarks
Species	M	FAO species code; NIL catches shall be recorded using FAO species code MZZ
Quantity	M	Live weight in kilogrammes; NIL catches shall be recorded using quantity = 0
Size class	О	Code for size distribution
Stock code	С	Code for the species stock. Mandatory if the catches caught belong to a stock as listed in NEAFC Recommendation 02:2011 (as amended)

f) Port of landing notification

Data used in the creation or correction of port of landing notification

Element name	Status (M = Mandatory O = Optional C = Compulsory if applicable)	Remarks
Туре	M	ARRIVAL where reason for arrival is landing
Predicted date and time	M	Estimated date and time UTC for the coming to port
Port	M	Name of port where transhipment/landing will take place.
		(ISO alpha-2 country code + 3 letter port code based on UN/LOCODE)
Landing site	С	Name of the buyer or other specifications describing exactly where in the port the landing will take place.
		Mandatory if available
Quantity on board	M	Quantity by species on board – each species to be entered separately
Species	M	FAO species code
Quantity	M	Live weight in kilogrammes
Size class	0	Code for size distribution
Stock code	С	Code for the species stock Mandatory if the catches caught belong to a stock as listed in NEAFC Recommendation

Element name	Status (M = Mandatory O = Optional C = Compulsory if applicable)	Remarks
		02:2011 (as amended).
Quantity to be landed	M	Quantity by species on board – each species to be entered separately
Species	M	FAO species code
Quantity	M	Live weight in kilogrammes
Size class	О	Code for size distribution
Stock code	С	Code for the species stock Mandatory if the catches caught belong to a stock as listed in NEAFC Recommendation 02:2011 (as amended).

2. CANCELLATION OF FISHING ACTIVITY REPORTS

Data used in the cancellation of a previously accepted Fishing Activity Report

Element name	Status (M = Mandatory O = Optional	Remarks	
	C = Compulsory if applicable)		
Report details			
Report identification	M	Unique identification of this Fishing Activity Report	
Report type	M	The same as the Report Type of the report being cancelled	
Purpose	M	CANCELLATION	
Creation	M	The date and time of the creation of the report by the FMC	
Originating FMC	M	ISO 3 letter country code of the flag State FMC	
Acceptance	M	The date and time of acceptance of the information in the FMC	
FMC marker	C	FMC marking	
		In case the report has been delayed, corrected/cancelled or generated manually by the FMC	
Referenced Report Identifier	M	The report identifier of report that is being cancelled	
Sequence number	О	Serial number of messages sent from a vessel to the final destination (XNE).	
		It is unique for each vessel for a calendar year. At the	

Element name	Status (M = Mandatory O = Optional C = Compulsory if applicable)	Remarks
	• •	beginning of the current year this value will be reset to 1 for each vessel and will increment at the sending of each message.

ANNEX VIII

DELIMITATION OF THE REGULATORY AREA

Any changes to the coordinates used for the database defined in Article 16(1)(f) shall be:

- Identified to the NEAFC Secretariat as changes in the delimitation of the Regulatory
 Area, with the number of points separately confirmed and a contact person identified
 for verification of resulting mapping;
- Submitted in decimal degrees and in the WGS84 datum, in an electronic version suitable for import directly into Geographic Information System (GIS) software, without the need for manual intervention;
- Latitude positive North Longitude positive East and plus sign (+) can be skipped for positive numbers.

ANNEX IX COMMUNICATION OF VMS REPORTS

Position Report				
Vessel identity: At leas	t 2 identifiers shall be	used. IMO shall be used where available.		
Data element	Status (M = Mandatory O = Optional C = Compulsory if applicable)	Remarks		
Radio call sign	M	Vessel registration detail; international radio call sign of the vessel		
IR	M	CFR		
External registration number	С	Vessel registration detail; the side number of the vessel or IMO number in the absence of a side number		
IMO	С	Vessel registration detail; IMO must be used where available.		
Flag State	M	Vessel registration detail; flag State of the vessel		
Vessel name	О	Vessel registration detail; name of the vessel		
Geographical coordinates		Position of the vessel transmitted by the VMS system at obtained date time.		
Latitude (decimal)	M	Activity detail; position at time of obtained date time		
Longitude (decimal)	M	Activity detail; position at time of obtained date time		
Speed	M	Activity detail; speed of the vessel		
Course	M	Activity detail; heading of the vessel		
Туре	M	Type of message shall be "ENTRY" for the first VMS message from the Regulatory Area as detected by the FMC of the Contracting Party. Type of message shall be "EXIT" for the first VMS message from outside the Regulatory Area as detected by the FMC of the Contracting Party, and the values for latitude and Longitude are, in this type of		

		message, optional. Type of message shall be "MANUAL" for reports communicated by vessels with a defective satellite-tracking device.
Date/Time	M	Date when the position of the vessel was taken by the vessels navigation equipment

ANNEX X NAF FORMAT REPORTING

1. DATA TRANSMISSION FORMAT

Each data transmission is structured as follows:

- characters in accordance with ISO 8859.1
- Each data transmission is structured as follows:
- double slash (//) and the characters SR indicate the start of a message;
- a double slash (//) and field code indicate the start of a data element;
- a single slash (/) separates the field code and the data;
- pairs of data are separated by space;
- the characters "ER" and a double slash ("//") indicate the end of a record.

2. FORMAT FOR ELECTRONIC EXCHANGE OF FISHERIES MONITORING, INSPECTION AND SURVEILLANCE INFORMATION

Format for	Format for electronic exchange of fisheries monitoring, inspection and surveillance information						
Category	Data element	Field code	Туре	Contents	Definitions		
System details	Start record	SR			Indicates start of the record		
uctans	End record	ER			Indicates end of the record		
	Return status	RS	Char*3	Codes	ACK / NAK = Acknowledged / Not Acknowledged		
	Return error number	RE	Num*3	001- 999	Codes indicating errors as received at operation centre, see Annex IX(D)(2)		
Message details	Address destination	AD	Char*3	ISO-3166 Address	Address of the party receiving the message, XNE for NEAFC		
	From	FR	Char*3	ISO-3166	Address of the transmitting party,		

Category	Data element	Field code	Type	Contents	Definitions
				Address	(Contracting Party)
	Type of message	TM	Char*3	Code	First three letters of the message type as in Annex IX€
	Sequence number	SQ	Num*6	NNNNN	Serial number of messages sent from a vessel to the final destination (XNE). It is unique for each vessel for a calendar year. At the beginning of the current year this value will be reset to 1 for each vessel and will increment at the sending of each message.
	Record number	RN	Num*6	NNNNN	Serial number of records sent from the FMC to XNE. It is unique for each FMC for a calendar year. At the beginning of the current year this value will be reset to 1 and will increment at the sending of each record.
	Record date	RD	Num*8	YYYYMMD D	Year, month and day in UTC from the FMC
	Record time	RT	Num*4	ННММ	Hours and minutes in UTC from the FMC
	Date	DA	Num*8	YYYYMMD D	Year, month and day in UTC of first transmission. In cases of RET messages first transmission is from the FMC, in all other cases first transmission is from the vessel.
	Time	TI	Num*4	ННММ	Hours and minutes in UTC of first transmission. In cases of RET messages first transmission is from the FMC, in all other cases first transmission is from the vessel.
	Cancelled report	CR	Num*6	NNNNN	Record Number of the record to be cancelled
	Year of the report cancelled	YR	Num*4	NNNN	Year in UTC of the report to be cancelled
Vessel registration	Radio call sign	RC	Char*7	IRCS Code	International Radio Call Sign of the vessel

Category	Data element	Field code	Туре	Contents	Definitions
details	Vessel name	NA	Char*45		Name of the vessel
	IMO number	IM	Num*12	NNNNNN NNNNN	IMO Number of the vessel
	Ext. registration	XR	Char*14		Side Number of the vessel
	Flag State	FS	Char*3	ISO-3166	State of registration
	Contracting Party internal reference number	IR	Char*3 Char*9	ISO-3166 + max. 9 characters	Three letter country code followed by 9 character unique vessel identifier attributed by the flag State pursuant to registration
	Port name	РО	Char*45		Port of registration of the vessel
	Vessel owner	VO	Char*250		Name and address of the vessel owner
	Vessel charterer	VC	Char*250		Name and address of the vessel charterer
Vessel details	Vessel capacity unit	VT	Char*2 Num*5	"OC" or "LC" Tonnage	"OC" OSLO 1947 Convention "LC" LONDON ICTM-69 Capacity of the vessel in metric tons
	Vessel power unit	VP	Char*2 Num*5	0-99999	Indication of which measurement unit applies "HP" or "KW" Total main engine power
	Vessel length	VL	Char*2 Num*3	"OA" or "PP" Length in meters	"OA"length overall,& "PP" length between perpendiculars Total length of the vessel in meters, rounded to the nearest whole meter
	Vessel type	TP	Char*3	Code	I
	Fishing gear	GE	Char*3	FAO Code	International Standard Statistical Classification of the Fishing Gear
Licence Details	Date of issuing	IS	Num*8	YYYYMMD D	Date of authorisation to fish for one or more regulated species
	Regulated resources	RR	Char*3	FAO Species Code	FAO Species Code for the regulated resources, separated by a space

Category	Data element	Field code	Туре	Contents	Definitions
	Start date	SD	Num*8	YYYYMMD D	Date on which the validity of the authorisation/suspension commences
	End date	ED	Num*8	YYYYMMD D	Expiry date of the validity of the authorisation to fish for the regulated resource
	Limited authorisation	LU	Char*1		"Y" or "N" to indicate whether a limited authorisation is valid or not
Surveillance/ Observed details	Latitude	LA	Char*5	NDDMM (WGS-84)	e.g. //LA/N6535 = 65°35' North
uctans	Longitude	LO	Char*6	E/WDDDM M (WGS-84)	e.g. //LO/W02134 = 21°34' West
	Speed	SP	Num*3	Knots * 10	e.g. //SP/105 = 10,5 knots
	Means of surveillance	MI	Char*3	NEAFC Code	"VES" = surface vessel, "AIR" = fixed wing aircraft, "HEL" = helicopter
	Assigned Inspector CP ID	AI	Char*7	NEAFC Code	ISO-3166 code for the Contracting Party followed by 4 digit number repeated as needed
	Observation Ser. No.	os	Num*3	0 – 999	Serial number of the observation during relevant patrol in the Regulatory Area
	Date of sighting	DA	Num*8	YYYYMMD D	Date when the vessel is sighted
	Time of sighting	TI	Num*4	ННММ	Time in UTC when the vessel is sighted
	Object identification	OI	Char*7	IRCS Code	International radio call sign of the sighted vessel
	Photography	РН	Char*1		Was there a photography taken,"Y" or "N"
	Free text string	MS	Char*255		Free text area

3. RETURN MESSAGES

The format specification when sending reports from the NEAFC Secretariat (XNE) to an FMC is as follows:

Return message format				
Data element	Field code	Mandatory/ Optional	Remarks	
Start record	SR	M	System detail; indicates start of record	
Address	AD	M	Message detail; destination, Contracting Party sending the report	
From	FR	M	Message detail; XNE is NEAFC (who is sending the return message)	
Type of message	TM	M	Message detail; message type RET for return message	
Sequence number	SQ	О	Reporting detail; serial number of the report from the vessel in the relevant year, copied from the report which is received.	
Radio call sign	RC	О	Reporting detail; international radio call sign of the vessel, copied from the report which is received.	
Return status	RS	M	Reporting detail; code showing whether the report/message is acknowledged or not (ACK or NAK)	
Return error number	RE	О	Reporting detail; number showing the type of error	
Record number	RN	M	Reporting detail; record number of the report/message which is received	
Date	DA	M	Message detail; date of transmission of the RET message from NEAFC (XNE) to the FMC	
Time	TI	M	Message detail; time of transmission of the RET message from NEAFC (XNE) to the FMC	
End of record	ER	M	System detail; indicates end of the record	

4. RETURN ERROR NUMBERS

Rejected (NAK) Follow- up action required	Accepted and Stored (ACK) Follow-up action required	Accepted and Stored (ACK) with warning	Error cause
101			Message is unreadable
102			Data value or size out of range
104			Mandatory data missing
105			This report is a duplicate; attempt to re-send a report previously rejected

Rejected (NAK) Follow- up action required	Accepted and Stored (ACK) Follow-up action required	Accepted and Stored (ACK) with warning	Error cause
106			Unauthorised data source
		150	Sequence error
		151	Date / Time in the future
		155	This report is a duplicate; attempt to re-send a report previously accepted
		250	Attempt to re-Notify a vessel
	251		Vessel is not notified
	252		Species not AUT, or LIM or SUS

5. Types of messages and reports

Code	Message/report	Remarks
RET	Return	Automatic electronic message pursuant to reception of records
SEN	Surveillance entry	Report transmitted by Contracting Party on the entry of surveillance craft in the R.A.
SEX	Surveillance exit	Report transmitted by Contracting Party on the exit of surveillance craft in the R.A
OBS	Observation	Report transmitted by Contracting Party on observations of fishing vessels in the R.A. by its inspectors assigned under this Recommendation

The list of codes of fishing vessel types and gear types shall be in accordance with the NEAFC Master Data Register available at https://www.neafc.org/mdr.

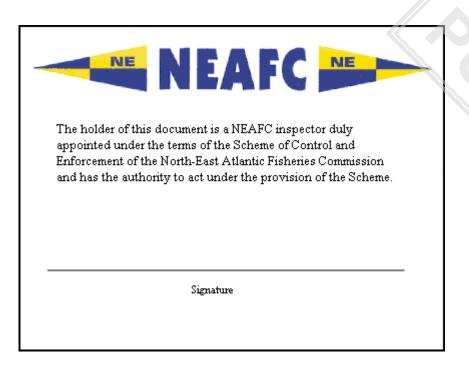
ANNEX XI FMC MARKING


The FMC shall use the following codes to tag reports before transmitting these reports to the NEAFC Secretariat when needed:

Code (one letter)	Description
D	Reports sent delayed and without changes from the FMC
C	Reports corrected or cancelled by the FMC.
M	Reports manually registered by the FMC.

The reports shall fulfill all technical requirements and format requirements.

ANNEX XII IDENTIFICATION OF INSPECTORS





The size *of the card* should be 10 x 7 cm and may be plastic laminated. The card number consists of the 3-alpha country code followed by a four digit serial number of the Contracting Party.

6250/24 LO/lf 129 LIFE.2 EN

ANNEX XIII

NOTIFICATION OF INSPECTORS AND INSPECTION PLATFORMS

1. Inspectors

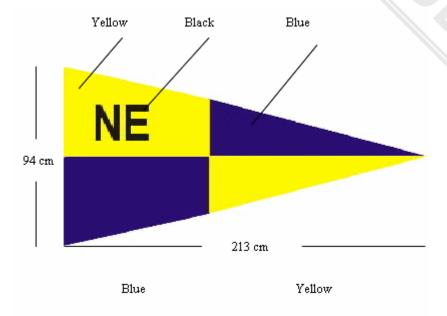
Data element	Field code	Status (M = Mandatory) (O = Optional)	Remarks
Inspectors Name	NA	M	The name of the inspector
CP unique ID	ID	M	The unique Contracting Party number preceded by the 3-alpha country code
E-mail address	*	M	E-mail address of the inspector

2. INSPECTION PLATFORMS

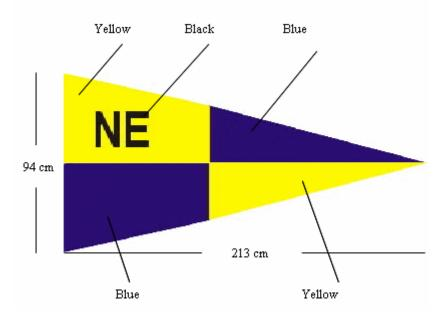
Data Element	Field code	Status (M = Mandatory) (O = Optional)	Remarks
Туре	*	M	Vessel, aircraft or helicopter
Flag State	FS	M	Flag State of the platform
Registration number	*	О	Flag State registration if available
Name	NA	О	Name of the platform if available
Radio Call Sign RC		M	International Radio Call Sign (IRCS)
Radio frequencies	*	M	Available radio frequencies (2182 kHz, Channel 16 etc.)
Telephone	*	О	Telephone number(s) if available
E-mail	*	О	E-mail address(es) if available

ANNEX XIV NEAFC INSPECTION SIGNAL

Two pennants, one directly above the other, are to be flown during daylight and in conditions of normal visibility.



Distance between the pennants shall not exceed 1 meter



Boarding crafts shall display one inspection pennant as indicated below. The pennant may be half scale. The pennant may be painted on the hull or any vertical sides of the craft. When painted, the black letters "NE" may be left out.

ANNEX XV NOTIFICATION OF SURVEILLANCE ACTIVITIES

1. REPORT OF ENTRY OF SURVEILLANCE CRAFT IN THE REGULATORY AREA

Surveillance Entry Message (SEN)					
Data element	Status (M = Mandatory) (O = Optional)	Remarks			
From	М	Message detail; address of the transmitting Contracting Party			
Record number	М	Message detail; message serial number in current year			
Type of message	М	Message detail; message type, SEN as entry report of the surveillance craft in the R.A.			
Record date	М	Message detail; date of transmission			
Record time	M	Message detail; time of transmission			
Means of surveillance	М	Surveillance detail; VES to indicate surface craft, AIR to indicate fixed wing aircraft, HEL to indicate helicopter			
Radio call sign	М	Surveillance detail; International radio call sign of the surveillance craft			
Assigned inspectors ID	M	Surveillance detail; card number, repeated as necessary			
Date	М	Surveillance detail; date of entry (1)			
Time	М	Surveillance detail; time of entry (1)			
Latitude	М	Surveillance detail; position at time of entry (1)			

Surveillance Entry Message (SEN)						
Data element	Status (M = Mandatory) (O = Optional)	Remarks				
Longitude	M	Surveillance detail; position at time of entry (1)				
End record	М	System detail; Indicates end of the record				

⁽¹⁾ Estimated when message is sent prior to entry of surveillance craft

2. REPORT OF EXIT OF SURVEILLANCE CRAFT FROM THE REGULATORY AREA

Surveillance Exit Message (SEX)					
Data element	Status (M = Mandatory) (O = Optional)	Remarks			
From	M	Message detail; address of the transmitting Contracting Party			
Record number	M	Message detail; message serial number in current year			
Type of message	M	Message detail; message type, SEX as exit report of the surveillance craft from the R.A.			
Record date	M	Message detail; date of transmission			
Record time	М	Message detail; time of transmission			
Means of surveillance	М	Surveillance detail; VES to indicate surface craft, AIR to indicate fixed wing aircraft, HEL to indicate helicopter			

Surveillance Exit Message (SEX)					
Data element	Status (M = Mandatory) (O = Optional)	Remarks			
Radio call sign	M	Surveillance detail; International radio call sign of the surveillance craft			
Date M		Surveillance detail; date of exit (1)			
Time	M	Surveillance detail; time of exit (1)			
Latitude	M	Surveillance detail; position at time of exit (1)			
Longitude	M	Surveillance detail; position at time of exit (1)			
End record	M	System details; Indicates end of the record			

⁽¹⁾ Same as the estimated surveillance detail in the SEN message when that message is being cancelled

ANNEX XVI SIGHTING REPORT

Sighting report (OBS)				
Data element	Code	Status (M = Mandatory) (O = Optional)	Remarks	
Start record	SR	M	System detail; indicates start of record	
Address	AD	M	Message detail; destination, 'XNE' for NEAFC	
From	FR	M	Message detail; address of the transmitting Contracting Party	
Record number	RN	M	Message detail; serial number in current year	
Type of message	TM	M	Message detail; message type, 'OBS' as Observation report	
Radio call sign	RC	M	Surveillance detail; international radio call sign of the surveillance craft	
Record date	RD	M	Message detail; date of transmission	
Record time	RT	M	Message detail; time of transmission	
Observation serial number	os	М	Surveillance detail; observation serial number	
Date	DA	M	Surveillance detail; date when vessel sighted	
Time	TI	M	Surveillance detail; time when vessel sighted	

Sighting report (OBS)				
Data element	Code	Status (M = Mandatory) (O = Optional)	Remarks	
Latitude	LA	M	Surveillance detail; latitude when vessel sighted	
Longitude	LO	М	Surveillance detail; longitude where vessel sighted	
Object identification	OI	М	Vessel registration detail; radio call sign of the sighted vessel	
External registration number	XR	М	Vessel registration detail; side number of the sighted vessel or IMO number in the absence of a side number	
Vessel name	NA	О	Vessel registration detail; name of the sighted vessel	
Flag State	FS	М	Vessel registration detail; flag State of the sighted vessel	
Vessel type	TP	О	Vessel characteristics; type of the sighted vessel	
Speed	SP	О	Surveillance detail; speed of the sighted vessel	
Course	СО	О	Surveillance detail; heading of the sighted vessel	
Activity	AC	М	Surveillance detail; activity of the sighted vessel	
Photograph	PH	М	Surveillance detail; was there a photograph taken of the sighted vessel, 'Y' or 'N'	
Comments	MS	О	Surveillance detail; free text to complete the report	
End of record	ER	М	System detail; indicates end of an individual record	

Positive identification can only be achieved by means of visual verification of the Radio Call sign or the External Registration Number displayed on the vessel.

If positive identification is not possible the reason shall be specified in the comments field.

The list of activities of the sighted vessel shall be in accordance with the NEAFC Master Data Register available at https://www.neafc.org/mdr.

ANNEX XVII NEAFC INSPECTION REPORT

CONTRACTING PARTY:	
ASSIGNED INSPECTION	NAME
VESSEL:	REGISTRATION NUMBER
	CALL SIGN
	NEAFC REFERENCE
ASSIGNED INSPECTORS:	NAME
	NEAFC REFERENCE
	NAME
	NEAFC REFERENCE

PART A. IDENTIFICATION OF INSPECTED VESSEL

A 1.1	IMO Number		A.6	Flag State
A 1.2	International Radio Call Sign		A.7	Master's name and address
A 1.3	Vessel name		A.8	Vessel activity
A.2	External Registration Number			
A.3	Vessel type			
A.4	Position of inspection determined by the inspection vessel		A.9	Position of inspection determined by the inspected vessel
	DATE			DATE
	TIME			TIME
	Latitude Longitude			Latitude Longitude

A.5	Equipment used to determine the position	A.10 Equipment used to determine the position
Observ	vations by the inspectors, if any:	
Initials	3:	

PART B. VERIFICATION

In the event that the result of the verification is positive indicate by encircling Y and if negative mark N, otherwise indicate or note the requested information.

B.1.	Vessel Document	ation	Checked:	Y/N
B.1.1.	Authorisation to fi Area :	sh in the NEAFO	Y/N	
B.1.2.	Authorisation to fi resources :	sh the following		
B.1.3.	Where appropriate,	Y/N	Certified Drawing or description of fish room kept on board:	Y/N
B.1.4.	Where appropriate,	Y/N	Certified Drawing or description of refrigerated sea water tanks kept on board:	Y/N
B.1.5.	Where appropriate,	Y/N	Certified Calibration tables of	Y/N

6250/24 LO/lf 139
LIFE.2 **LIMITE EN**

			refrigerated sea water tanks kept on board:					
Observation	ns by the inspectors	s, if any:						
Initials:								
B.2. Repor	cting of vessel mov	ements/VMS	Checked:	Y/N				
B.2.1. FIS	HING TRIP		B.2.2. REPORTS	S / VMS				
	Arrival in NEAFC RA	Last position communicated	VMS transponder installed	Y/N				
			VMS system operative	Y/N				
Date			Are reports communicated <i>If Yes, note:</i>	Y/N				
Time				(a) Catch on Entry report				
	_		date:					
Longitude				(b) Daily catch report ¹				
			date:					
Latitude				(c) Transhipment				
			date:					
Days in NE	EAFC R.A			(d) Last manual position report				

			d	ate:		(e) Catch on Exit report								
			d] ate:										
•														
B.3 Recor	ding of f	ishing	effort and catches											
B.3.1	Fishing	g Logb	ook		Checked:	Y/N								
B.3.1.1.	Are rec	ording	s made in accordance w	ith Arti	cle 9:	Y/N								
B.3.1.1.1	If not, indicate the inaccurate or missing recording(s):													
		(a)	logbook not bound with numbered pages;											
		(b)	fishing gear used;											
		(c)	recording of catches by species and total;											
		(d)	fishing zones / location;											
		(e)	where appropriate,	Y/N	transhipn	nents;								
		(f)	where appropriate,	Y/N	transmiss hail repor									
		(g)	certification of recordings by the master.											
		(h)	other:											
B.3.2	Produc	tion L	ogbook and Stowage Pl	an		Checked:	Y/N							
B.3.2.1	Are pro	ductio	n logbook and stowage	plan re	quired :	Y/N								

6250/24 LO/lf 141
LIFE.2 LIMITE EN

B.3 Recor	ding	of fish	ing effort a	nd c	catche	s							
B.3.2.2	Proc	duction	logbook av	ailal	ble :				Y/N	If No, go to 3.2.4			
B.3.2.3	If Y	es, Info	ormation:						COMPLETE/INCOMPLETE				
B.3.2.3.1	If no	ot, indi	cate the mis	sing	infori								
					(a)	quantitie weight b presenta	y type o	of comn					
					(b)	conversi presenta		ors for e	ach type of				
					(c)	certifica master.	tion of r	ecordin	gs by the				
					(d)	other:							
B.3.2.4.	A st	owage	plan mainta	inec	d:		Y/N						
B.3.2.5.	If Y	es, Info	ormation:						COMPLETE/INCOMPLETE				
B.3.2.5.1.	If no	ot, indi	cate the mis	sing	infor	mation:							
		(a)	quantities commerci species as	al pı	resenta	ation and							
	(b) quantities by type of commercial presentation and species in the I not identified.												
		(c)	other:										
B.4.	Cat	ches re	etained on b	oar	·d		Checked:	Y/N					
B.4.1	_	intities orded b	y the maste	r									
SPECIES		DEG	CLARED Q (Kilog	-		IES ON B weight)	OARD		Where available	CONVERSION FACTOR			
	On		Caught ²	Tra	ansshi	pped ³	Total c	n	PROCESSE D				

Board ¹	Board ⁴	QUANTITIE S (Kilograms Processed weight)	
TAL			

- 1. Quantities on board when entering the NEAFC RA
- 2. Quantities caught and retained on board in the NEAFC RA
- 3. Quantities loaded (+) or unloaded (-) in the NEAFC RA
- 4. Total declared quantities on board at the time of inspection

B.4.2	Quantities on board detern	Quantities n board determined by the inspectors											
SPECIES	QUANTITY (Kilograms Processed weight)	VOLUME/ DENSITY FACTOR/ CONVERSION FACTOR	CALCULATED QUANTITIES (Kilograms Live weight)	Difference (%) ¹	OBSERVATIONS								
TOTAL													

B.3 Recor	ding	gof	fishir	ıg e	ffort	and	d ca	tch	es													
1. Different board as d						ities	on	boa	ırd a	as de	etern	nine	ed l	by t	he ir	spe	ctors a	nd the	e total o	quar	ntities on	
B.5	Fis	Fishing gear and markings												Ch	Checked: Y/N							
B.5.1	1 -	Type of fishing gear used (https://www.neafc.org/mdr/NEAFC_GEAR_TYPE):																				
B.5.2	(ht	Type of net attachments used (https://www.neafc.org/mdr/NEAFC_GEAR_DEVICE S_AND_ATTACHMENT):																				
B.5.3	Sta	tion	ary g	ear	used	ma	rkec	l : Y	Y/N							Co	mmen	t:				
B.5.4	Un	usec	d gear	r sec	curel	y las	shec	l an	d st	owe	ed: Y	/N				Co	mmen	t:				
B.5.5	Me	sh i	neasi	uren	nent	of g	gear	us	ed							Ch	ecked	Y/N				
B.5.5.1	Co	d en	d (in	clus	ive o	of le	ngth	ene	er(s)), if	any	- Sa	amj	ple	of 20) me	eshes					
Type of Gear ¹		CONDITION: WET/DRY MATERIAL:													Avera width (in m		th		Legal size (in mm)			
		MESH SIZE (WIDTH) In Millimetres																				
								<u> </u> -							+							
¹ https://	www.	nea	ıfc.or	g/m	dr/N	EA.	FC_	GE	EAR	_ T	YPE					•						
B.5.5.2.	Ch	afer	Sam	ples	of			me	she	S												
Type ¹	MES	CONDITION: WET/DRYMATERIAL: MESH SIZE (WIDTH) In Millimetres									Average width (in mm)			Legal size (in mm)								

6250/24 LO/If 144
LIFE.2 **LIMITE EN**

https://w	ww.nea	fc.orş	g/md	r/NE	AFC	_GEA	1 <i>R_I</i>	DEVI	ICES	S_AN	ID_A	TTA	СНЛ	1EN	TS			1
3.5.5.3.F	Rest o	fnet	: - S	amj	ole (of 20	me	she	s									
Type ¹	COl	NDI	TIC)N :	WE	ET/D	RY	MA	ATE	CRIA	AL:						Average width (in mm)	Legal size (in mm)
	ME In M				VID	ТН)												
) FIZ	ICE	7 43	7D 4	TTA	CIII	(E)	T/T/C			l

PART C. EVALUATION

C.1.1	Analysis of catches of	of the last haul	Checked:	Y/N
Sample taken:	Y/N	Weight: in Kg.	Visual Estimate:	Y/N
Species FAO Alpha Code	Weight of species (live weight Kg)	% undersized fish	% discards	Remarks
TOTAL				

PART D. COOPERATION

D.1		Level of cooperation deemed appropriate:	Y/N	
D.1.	.1	If not, indicate the shortcomings:		
	(a)	prevented an inspector from carrying out his duties;		
	(b)	falsifying or concealing the markings, identity or registration of the fishing vessel;		
	(c)	concealing, tampering with or disposing of evidence relating to an investigation;.		
	(d)	failure to facilitate prompt and safe boarding and disembarkation;		
	(e)	failure to allow the inspectors to communicate with authorities of the flag contracting Party and the inspecting contracting Party;		
	(f)	failure to provide access to relevant areas, decks and rooms of the fishing vessel, catch (whether processed or not) nets or other gear, equipment, and any relevant documents		
Obs	ervati	ons by the inspectors if any:		
Init	ials:			

PART E. INFRINGEMENTS AND OBSERVATIONS

E.1. Infringements	
Article	Cite NEAFC provision(s) violated and summarise observations and pertinent facts
Seal Number(s)	Refer to evidence, documentation or photographs
PART E INFRINC	GEMENTS AND OBSERVATIONS
E.2. Observations	by the inspectors
	Initials:
	initiais.
Statement of witne	

Date	Signature
Name	Address
PART E INFRINGE	NTS AND OBSERVATIONS
E.3. Observations by	Master
I, the undersigned, M	er of the vessel
been delivered to me	py of this report and second photographs taken, if any, have this date. My signature does not constitute acceptance of any its report, except my own observations, if any.
Signature:	Date:

PART F. DECLARATION BY NEAFC INSPECTORS

Date	and time arrived on board	UTC
Date	and time of departure	UTC
Where appropriate,		
Date	and time of the termination of the inspection	UTC
Inspector's Signature(s)		
Inspector's name(s)		

ANNEX XVIII

CONSTRUCTION AND USE OF BOARDING LADDERS

- 1. A boarding ladder shall be provided which shall be efficient for the purpose of enabling inspectors to embark and disembark safely at sea. The boarding ladder shall be kept clean and in good order.
- 2. The ladder shall be positioned and secured so that:
 - (a) it is clear of any possible discharges from the vessel;
 - (b) it is clear of the finer lines and as far as practicable in the midlength of the vessel;
 - (c) each step rests firmly against the vessel's side.
- 3. The steps of the boarding ladder shall:
 - (a) be of hardwood or other material of equivalent properties, made in one piece free of knots; the four lowest steps may be made of rubber of sufficient strength and stiffness, or of other suitable material of equivalent characteristics;
 - (b) have an efficient non-slip surface;
 - (c) be not less than 480 mm long, 115 mm wide, and 23 mm in thickness, excluding any non-slip device or grooving;
 - (d) be equally spaced not less than 300 mm or more than 380 mm apart;
 - (e) be secured in such a manner that they will remain horizontal.
- 4. No boarding ladder shall have more than two replacement steps which are secured in position by a method different from that used in the original construction of the ladder and any steps so secured shall be replaced, as soon as reasonably practicable, by steps secured in position by the method used in the original construction of the ladder. When any replacement step is secured to the side ropes of the boarding ladder by means of grooves in the side of the step, such grooves shall be in the longer sides of the steps.
- 5. The side ropes of the ladder shall consist of two uncovered manila or equivalent ropes not less than 60 mm in circumference on each side; each rope shall be left uncovered by any

6250/24 LO/lf 149
LIFE.2 **LIMITE EN**

- other material and be continuous with no joints below the top step; two main ropes, properly secured to the vessel and not less than 65 mm in circumference, and a safety line shall be kept at hand ready for use if required.
- 6. Battens made of hardwood, or other material of equivalent properties, in one piece, free of knots and between 1,8 and 2 m long, shall be provided at such intervals as will prevent the boarding ladder form twisting. The lowest batten shall be on the fifth step from the bottom of the ladder and the interval between any batten and the next shall not exceed nine steps.
- 7. Means shall be provided to ensure safe and convenient passage for inspectors embarking on or disembarking from the vessel between the head of the boarding ladder or of any accommodation ladder or other appliance provided. Where such passage is by means of a gateway in the rails or bulwark, adequate handholds shall be provided. Where such passage is by means of a bulwark ladder, such ladder shall be securely attached to the bulwark rail or platform and two handhold stanchions shall be fitted at the point of boarding or leaving the vessel not less than 0,70 m or more than 0,80 m apart. Each stanchion shall be rigidly secured to the vessel's structure at or near its base and also at a higher point, shall be not less than 40 mm in diameter, and shall extend not less than 1,20 m above the top of the bulwark.
- 8. Lighting shall be provided at night so that both the boarding ladder overside and also the position where the inspector boards the vessel shall be adequately lit. A lifebuoy equipped with a self-igniting light shall be kept at hand ready for use. A heaving line shall be kept at hand ready for use if required.
- 9. Means shall be provided to enable the boarding ladder to be used on either side of the vessel. The inspector in charge may indicate which side he would like the boarding ladder to be positioned.
- 10. The rigging of the ladder and the embarkation and disembarkation of an inspector shall be supervised by a responsible officer of the vessel. The responsible officer shall be in radio contact with the bridge.
- Where on any vessel constructional features such as rubbing bands would prevent the implementation of any of these provisions, special arrangements shall be made to ensure that inspectors are able to embark and disembark safely.

6250/24 LO/lf 150 LIFE.2 **LIMITE EN**

ANNEX XIX INFORMATION TO DESIGNATE PORTS

Port iden	tification								
Country	Port name	Port code (1)	Border Inspection	Type of port					
Country	(1)	(UN/LOCODE, if available)	Control Post (Yes / No)	Landing	Transhipment	Other port services			
(1) Code a	nd name a	appearing on the UNEC	CE list.	•					

ANNEX XX

PORT STATE CONTROL FORMS

NEAF	C PORT	STATE	CO	ONTROL	FORM	M PSC 1										
PART A	: To be cor	npleted by		master of the	e vessel	. Please w	rite ii									
Name of	f vessel:		IM	IO number:1				Radio Sign:	Call		Flag State	e:				
Email a	drace:		То	lanhona nun	har:			Foy n	ımbar:		Inmarsat number:					
Eman ac	iuress.		Telephone number:						Fax number: Inmarsat num							
Vessel r	naster's nan	ne	Ve	essel master's	nationa	ationality			1		Certificate of Registry ID					
Vessel d	limension:		Le	ength (m)		Beam(m)						Draf t (m)				
Port Sta	te							transh	f landing ipment, er Use of			<u> (III) </u>				
Reason for port entry				nding: /n)		Tranship (y/n)	Transhipment:					Oth er: (y/n				
If the "Reason for Port Entry							he infor	ma			iving	vessei	l:			
Name:			IM	10 number:	Radio C	all Si	gn:			Flag Stat	te:					
Lastman	4 of coll							Data								
	Last port of call Estimated time of arrival				Date:			Date:			Time	1				
Liman	od tillic of di	iiivai			Date.						UTC:					
Total	catch on b	ooard - a	ll aı	reas								•	Catc. be lande			
Species 3	Product ⁴	Packaging or Container	processing			rea of catch					onversion	Product Weight (kg)	Prod Weig (kg)			
					NEAFO (ICES s	subareas	Sub	FO RA	Other Areas							
															-	
PART B: For official use only - to be						tad by tl	10 El	o a Cto	t o							
				must respo						,	NEAF	NAFO) RA			
	ig in the b				mu to	10110	ع 111	, quest	ions by		C CA	IVALUKA				
											Yes	No	Yes	No		
a) The	tishino ve	essel dec	lare	ed to have o	canoht	the fish	had	suffici	ent			1				

6250/24 LO/If 152 LIFE.2 **LIMITE EN**

quota for the specie								
b) The quantities or								
account for the calc	ulation of an	y catch o	r effort	limitat	tions that may be			
applicable								
c) The fishing vesse	el declared to	have cau	ught the	fish h	ad authorisation			
to fish in the area de								
d) The presence of	the fishing vo	essel in th	ne area o	of catc	h declared has			
been verified accord	ding to VMS	data						
Flag State confirma	tion: I confir	m that th	e above	inforn	nation is complet	e, true and	l correct	to the
best of my knowledg	ge and belief	•						
Name and Title:						Date:		
Signature:			Of	fficial	stamp:			
PART C: NEAFC I	Port-State Au	ıthorisatio	on					
Authorisation given	to commend	ce Landir	ng, trans	shipme	nt operations or o	other use o	f port ser	rvices for
fisheries resources	caught in the	NEAFC	Conver	ntion A	rea		-	
Name of Port State:	:							
Authorisation:	Yes:		No	0:		Date:		
Signature:	•	'	Of	fficial		•		
C			sta	amp:				
NOTES			"					
 Fishing vesse 	els not assigne	ed an IMO	number	shall p	rovide their extern	al registrati	ion numbe	er
2. If necessary,								
3. FAO species	code							
4. The list of co	des for produ	ct presenta	ations an	d pack	aging can be found	l in the NEA	AFC Mast	ter Data
Register								
		-	_	e found	l in the NEAFC M	aster Data I	Register	
6. Black ink is r	required <u>if</u> fax	ing forms						
NEAFC PORT STA	ATE CONTI	POL FOI	DM DCA	~ ?				
NEAFC FUNI SIA	AIE CONII	NOL FUI	MM FSC	4ر				
PART A: To be cor each donor vessel.				essel.	A separate form	shall be o	complete	ed for
	IMO numbe			Call S	Sion:	Flag State	۵٠	
raille of vessel.	IIVIO IIUIIIUC	1.	Raule	, Call k	91511.	rag State	··	

PART A: To be co				sepa	rate forn	n shall be completed for		
Name of vessel:	IMO number: ¹		Radio Call Sig	n:		Flag State:		
Email address:	Telephone numb	Fax number:			Inmarsat number:			
Vessel master's name	Vessel master's nationality	;	Vessel owner			Certificate of Registry ID		
Vessel dimension:	Length (m)		Beam (m)		Draft (m)			

6250/24 LO/If 153
LIFE.2 **LIMITE EN**

Port Sta	te						ship	anding oment or ort	other					
Last por	t of call					Date	:							
Reason f Entry	For Port	Lan	ding:	(y/n)		Transhipment: Othe (y/n) (y/n)								
If the "Red Name:	uson for Po	rt Entr	y" is " IMC	Transl D numl	hipmen ber: ¹			shall inclu Call Sign:	de the i	info	rmation abou		e recei	ving vessel:
Details belo	w refer to th	e transi	hipmen	ts at sea	ı						·			
Date of tranship	ment ⁷					Locat transl				a	ranshipmo uthorisatio relevant			
Estimate	ed time of	arriv	val			Date			Time UTC					
Estimate	d Time of	`Arriv	al:			Date			Time					
Catch In Vessel	formatio	n for	Dono	r Ves	ssels:	A sepa	rate	e form sh	all be	col	mpleted fo	r ea	ch D	onor
Name of	vessel:		IMO	num ¹	ber:1		Ra	dio Call S	Sign:		Flag Stat	e:		
	r	Γotal	catch	on b	oard -	- all ar	eas				Catch	to b	e lan	ded ²
Species ³	Product ⁴	Packa or Conta		Type Proce	of ssing ⁵		Aı	rea of catch			Conversion Factor	Pro We (kg	duct ight)	Product Weight (kg)
						NEAFO CA (ICES subarea and division	ıs	NAFO RA (Sub Division)	Δ.	Oth	er Areas			
PART B	For offic	ial us	e only	/ - to l	oe con	npleted	l by	the Flag	State					
The Flag	State of t	he ve	ssel m	iust re	espond	l to the	foll	owing qu	estion	ıs	NEAFC (CA		NAFO RA

6250/24 LO/If 154
LIFE.2 **LIMITE EN**

by marking in the box "	y marking in the box "Yes" or "No"										
a) The fishing vessel dec quota for the species dec		e caught the	e fish had s	sufficient							
c) The fishing vessel decauthorisation to fish in t			e fish had								
d) The presence of the fi been verified according	-		of catch de	eclared has							
Flag State confirmation: best of my knowledge ar	•	at the abov	e informati	ion is compl	ete, true and	d correct	to the	2			
Name and Title:					Date:						
Signature:			Official S	stamp:							
PART C: NEAFC Port	State Author	isation									
Authorisation given to c fisheries resources caug					other use of	f port ser	vices	for			
Name of Port State:											
Authorisation:	Yes:		No:		Date:						
Signature:			Official s	tamp:							
NOTES	4 again 1	IMO1		ida thair		ion 41					

- 1. Fishing vessels not assigned an IMO number shall provide their external registration number
- 2. If necessary, an additional form or forms shall be used
- 3. FAO species code
- 4. The list of codes for product presentations and packaging can be found in the NEAFC Master Data Register
- 5. The list of codes for type of processing can be found in the NEAFC Master Data Register
- 6. Black ink is required when faxing forms
- 7. If the catch specified in this PSC2 form has been accepted from the donor vessel in more than one transhipment, the date and location of the final transhipment operation should be entered.

6250/24 LO/lf 155 LIFE.2 **LIMITE EN**

ANNEX XXI

GENERAL GUIDELINES FOR RISK MANAGEMENT IN RELATION TO PORT STATE CONTROL

- 1. Risk management means the systematic identification of risks and the implementation of all measures necessary for limiting the occurrence of those risks. This includes activities such as collecting data and information, analysing and assessing risks, preparing and taking action and regular monitoring and review of the process and its outcomes.
- 2. On the basis of a risk assessment, Member States in coordination with EFCA shall define a risk-management strategy to facilitate compliance with this Regulation. That strategy should encompass the identification, description and allocation of appropriate cost-effective control instruments and inspection means, in relation to the nature and the estimated level of each risk, and the achievement of target benchmarks.
- 3. Risk-assessment and management criteria are laid down for checking, inspection and verification activities in order to allow timely risk analyses and general assessments of relevant control and inspection information.
- 4. Individual fishing vessels, groups of fishing vessels, operators, and/or fishing activity, on different species and in different parts of the Convention Area are subject to control and inspections in accordance with the level of risk attributed, using, inter alia, the following general assumptions of risk-level criteria in relation to the Port State Control of landings and transhipments in port:
 - (a) catches taken by a non-Contracting Party vessel;
 - (b) frozen catches;
 - (c) catches of a large volume;
 - (d) catches previously transhipped at sea;
 - (e) catches taken outside the waters under the jurisdiction of Contracting Parties, i.e. in the Regulatory Area;
 - (f) catches taken both inside and outside the Convention Area;

- (g) catches of high value species;
- (h) catches of fishery resources for which there are particularly limited fishing opportunities; and
- (i) number of inspections previously carried out and number of detected infringements for a vessel and/or operator.

ANNEX XXII PORT INSPECTION FORM

Please note that this version of form PSC3 has been formatted specifically for inclusion in the print version of the NEAFC Scheme and as such is recommended only for reference.

Form PSC3

Inspection Repo	ort Numl	ber:								
EPSC Reference	e Numbe	er:								
A. INSPECTIO	N REFE	RENC	CE							
Landing	Yes	No Transh		ipment Yes		No	Other reason for port entry			
Port State			Port of	landing or transhipment						
						- II				
Vessel name	Flag	State	IMO Numbe	er ¹	International Radio call sign					
Landing/tranship started	Date		Time							
Landing/tranship ended	Date		Time							
						1				
Vessel Type	Certif of Re ID	ficate gistry	Port of Registry		VMS					
Vessel master's n	Vesse maste nation	er's	Fishing master' name		Fishing master's nationality					

the print version of the NEAFC Scheme and as such is recommended only for reference. Form PSC3 **Inspection Report Number: EPSC Reference Number:** A. INSPECTION REFERENCE Vessel's owner/operator Vessel's beneficial owner⁸ Vessel's agent Last Port of Call Date **B. INSPECTION DETAILS** Name of Donor Vessel² IMO Radio Call Flag State Number¹ sign B1. CATCH RECORDED IN THE LOGBOOK Species³ Declared Area of Conversion Factor Used live weight catch kg

Please note that this version of form PSC3 has been formatted specifically for inclusion in

						cases when		l has en	gaged ir	ı transhi	pment
Species ⁴	Product 5	Packaging or Container	Type of processing	Area of Catch	Product weight landed in kg	Conversion Factor	Equivalent Live weight	Diff (kg) between live weight declared in the logbook and the live weight landed	Diff (%) between live weight declared in the logbook and the live weight landed	Diff (kg) between product weight landed and PSC 1/2	Diff (%) between product weight landed and PSC 1/2
Releva	nt Tran	shipment	Authorisa	ation:							
						UTHORIS e 23.3/ NA			CONFIR	MATIC)N
Name (of Stora	ige:									
Name o	of Com	petent Au	thorities:								
Deadli	ne for R	Receiving	Confirma	ition:							

6250/24 LO/If 160
LIFE.2 **LIMITE EN**

B4. FISH RETAINED ON BOARD														
Species ⁶	Product ⁷	Type of Packaging or Container	Type proce	e of essing	Area of Catch	Produ Weigh (kg)		onversion actor	Live weight (kg)	Diff (kg) between product weight on board and PSC 1/2		between product weight on board and PSC 1/2		%) en ct weight ard and /2
C. RES	ULTS OF	FINSPECT	ION		-		•			-				
C1. GE	NERAL													
Inspecti	on Starte	d						Date:				Time):	
Inspecti	on Ended	l						Date:			Time:			
	n other R	FMO areas g	where	e fishir	ng or fish	ing re	lated a	activities	have be	en und	lertak	en inc	luding	g any
RFMO	RFMO			Vessel Identifier			Flag State Status		Ves	Vessel on auth list		rised		essel IUU st
Observation														

6250/24 LO/lf 161 LIFE.2 **LIMITE EN**

B4. FIS	H RETA	INED ON I	BOAI	RD								1	
Species ⁶			e of eessing	Area of Catch	Product Weight (kg)		conversion actor	Live weight (kg)	Diff (kg between weight of and PSC	product on board	betv proc	C(%) ween duct weigh board and C1/2	
	AR INSPI	ECTION IN	POI	RT (In	accordan	ce with	Anı	nex XVII	(e))				
					Date gea	ar inspe	cted						
	Number of Gear Inspected Has the vessel been cited?				2 get		No:			If yes, complete the full verification of inspection in port. If no, complete the form with the exception of the seal details			
B. Otte	r Trawl (details				·		_					
Seal Nu	mber				Is the seal undamaged?				Yes:		No:		
Gear Ty	pe:												
Attachn	nents:												
Grate B	ar Spacin	ng (mm):											
Mesh ty	rpe												
Average	e Mesh si	zes (mm)		1									
Trawl p	art												
Wings													
Body													
Lengthe	ning Pie	ce											
Codend													

6250/24 LO/If 162 LIFE.2 **LIMITE EN**

D. OBSERVATIONS BY THE M	MASTER/REPRESENTA	ATIVE OF THE MA	ASTER								
I, the undersigned, Master of the	vessel/Representative of	the Master									
hereby confirm that a copy of this constitute acceptance of any part	of the contents of this re	port, except my owr	observations, if any.								
	Signature: Date:										
E. INFRINGEMENTS AND FOI	LLOW-UP										
E1. NAFO											
E.1 A Sea Inspection											
Infringements resulting from Insp	pections inside NAFO RA	A									
Inspection Party	Date of Inspection	Division	NAFO CEM infringement legal reference								
E1B Port Inspection results											
(a) – Confirmation of Infringeme	nts found at sea inspection	on									
NAFO CEM Infringement legal r	reference		National Infringement Legal Reference								
(b) – Infringements found at sea i	nspection and not possib	ole to be confirmed of	during the Port Inspection								
Comments:											

6250/24 LO/If 163
LIFE.2 **LIMITE EN**

B4. FIS	H RETA	INED ON E	BOARD									
Species ⁶	Product ⁷	Type of Packaging or Container	Type of processing	Area of Catch	Product Weight (kg)	Conversion Factor	Live weight (kg)	Diff (kg) between product weight on board and PSC 1/2	Diff (%) between product weight on board and PSC 1/2			
(c) - Ad	ditional i	nfringemen	ts found du	ring the F	ort Insp	ection						
NAFO (CEM Infi		National Infringement Legal Reference									
E2. NEA	AFC INF	RINGEME	NT NOTED)								
Article:						NEAFC provision(s) violated and summary of pertinent facts						
Inspect	ors Obse	ervations:										
Action '	Taken:											
Inspect	ing auth	ority / agen	cy:									
Inspect	ors Nam	e	In	spectors	Signatu	re		Date and Pla	ce			
F: DIST	RIBUTI	ON										
Copy to	flag state	e	Co	opy to NE	EAFC Se	cretariat		Copy to NAFO Executive Secretariat				

6250/24 LO/lf 164 LIFE.2 **LIMITE EN**

¹ External registration number for fishing vessels without an IMO number.

 $^{^{2}}$ In case where a vessel has engaged in transhipment operations. A separate form shall be used for each donor vessel.

^{3, 4, 6} FAO species code.

5,7 The lis	t of codes	for product	presentations and	packaging can	be found in t	the NEAFC 1	Master Data Register.
-------------	------------	-------------	-------------------	---------------	---------------	-------------	-----------------------

⁸ If known and if different from vessel's owner.

^{9, 10} The list of codes for type of processing can be found in the NEAFC Master Data Register.